V.A. PROPERTY ONE, LLC, APPLICANT

PUBLIC HEARING to consider **Certificate of Appropriateness No. 666** – A request to construct a new freestanding pergola structure with retractable fabric canopies on the north side of the former Chamber of Commerce Building (Historic Landmark No. 40; Santa Fe Depot National Historic District), located at 347 Orange Street in the Village Center (VC) District of the Transit Villages Specific Plan (APN: 0169-281-39-0000).

HISTORIC AND SCENIC PRESERVATION MEETING: December 1, 2022

Planner: Emily Elliott, AICP, Contract Planner

PROCEDURE FOR PUBLIC HEARING

- 1. Chairperson declares the meeting open as a public hearing.
- 2. Chairperson calls upon staff for report.
- 3. Chairperson calls for questions/comments from members of the Commission.
- 4. Chairperson calls upon applicant, or its representative, for comments/testimony.
- 5. Chairperson calls for comments/questions/testimony from members of the public (3 minutes per speaker).
- 6. Chairperson calls upon the applicant, or representative, for rebuttal comments (5 minutes).
- 7. Chairperson closes the public hearing.
- 8. Commission considers the motion(s) and votes.

SYNOPSIS

1. Historic Designation: The Chamber of Commerce Building at 347 Orange Street is

designated as Historic Landmark No. 40, and is also a contributor to the National Register-listed Santa Fe Depot Historic District. The adjacent building to the north, the historic Santa Fe Railroad Station (351 Orange Street) is an individually designated historic property on the National Register as a contributor to the Santa Fe Depot Historic

District.

2. Existing Land Use: The historic Chamber of Commerce Building is currently

vacant during restoration and rehabilitation work on the

property and surrounding buildings.

3. Historic and Scenic Preservation Commission submittal dates:

(A) Date Submitted: November 1, 2022

(B) Date Accepted as Complete: November 3, 2022

(C) Historic and Scenic Preservation

Commission Meeting: December 1, 2022

4. Attachments:

- (A) Location Map & Aerial Photo
- (B) Historic Resources Maps
- (C) Architectural Plans
- (D) Santa Fe Depot Historic District National Register Form
- (E) Resolution No. 2022-19, with Conditions of Approval

PROPOSAL

The applicant is proposing to rehabilitate the former Chamber of Commerce Building (Historic Landmark No. 40) located at 347 Orange Street (see Attachment A – Location Map & Aerial Photo). Rehabilitation work is underway after being previously approved by Certificate of Appropriateness No. 638. The applicant wishes to modify the previously approved (but not yet constructed) patio cover that was to be attached to the existing building and change the design to a freestanding pergola detached from the building. Therefore, a new Certificate of Appropriateness is warranted for the modified scope of work for the new pergola. The new freestanding pergola structure with retractable fabric canopies will feature festoon or string lights and be enclosed by a fence on three sides.

BACKGROUND

The historic Chamber of Commerce Building was constructed in 1912 and has been adaptively reused over the years for various office, retail, and personal services types of uses. It is a contributing structure located within the Santa Fe Depot Historic District.

The Santa Fe Depot Historic District (District) is a National Register-listed historic district established in 1991. The District is bounded by Eureka Street to the west, North 5th Street to east, Redlands Boulevard to the south, and the railroad tracks and Stuart Avenue to the north (see Attachment B – Historic Resources Map).

The applicant obtained the services of Architectural Resources Group, as an architect/conservator, to ensure the project is consistent with the Secretary of the Interior's Standards for the Treatment of Historic Properties. The adaptive reuse of the Chamber of Commerce building was previously reviewed and approved under COA No. 638 in November 2021.

ANALYSIS

A) Zoning

The property is located within the Village Center district of the Transit Villages Specific Plan. The scope of work for the rehabilitation does not include any new building additions or expansions at this time, nor will there be changes of use in the adjacent buildings. As such, development standards such as lot coverage, setbacks, and building heights will not be affected by the project and will not alter the site's conformity with the underlying zoning district.

B) Secretary of the Interior Standards and Guidelines

Staff utilized the 2017 revision of the Secretary of the Interior's Standards for the Treatment of Historic Properties with Guidelines for Preserving, Rehabilitating, Restoring & Reconstructing Historic Buildings to review the project plans. The project was identified as a rehabilitation project, which is defined "as the act or process of making possible a compatible use for a property through repair, alterations, and additions while preserving those portions or features which convey its historical, cultural, or architectural values." The rehabilitation standards acknowledge the need to alter or add to a historic building to meet continuing or new uses while retaining the building's historic character.¹

In rehabilitation, historical building materials and character-defining features are protected and maintained. However, greater latitude is given to replace extensively deteriorated, damaged, or missing features using either the same material or compatible substitute materials. Rehabilitation also allows alterations and the construction of a new addition, if necessary, for a continuing or new use for the historic building.²

After reviewing the project plans, staff determined that the project complies with the Standards for Rehabilitation.³ The following are the ten guidelines for a project to meet the Standards for Rehabilitation and the reasons why this project is in compliance. It is not necessary for a project to meet all ten guidelines, as the guidelines are intended as an advisory tool to help guide work or changes to historical resources.

¹ Kay D. Weeks and Anne E. Grimmer, 2017, Secretary of the Interior's Standards for the Treatment of Historic Properties with Guidelines for Preserving, Rehabilitating, Restoring & Reconstructing Historic Buildings. U.S. Department of the Interior, National Park Service, Technical Preservation Services, Washington, D.C, page 75.

² Weeks and Grimmer, 2017, page 77.

³ Weeks and Grimmer, 2017, page 76.

1. A property will be used as it was historically or be given a new use that requires minimal change to its distinctive materials, features, spaces, and spatial relationships.

The subject building was constructed in 1912 and originally served as the city's Chamber of Commerce building. The subject building is currently used as a restaurant and will continue as a restaurant. The pergola addition will require minimal change to the building's spaces and spatial relationships, and no changes to the building's distinctive materials or physical features.

The project proposes to construct a new, cantilevered steel-frame pergola structure (painted dark brown/bronze) with a retractable fabric awning in the plaza directly adjacent to the north side of the Chamber of Commerce building. The pergola will be free standing and have a rectangular footprint measuring approximately 32 feet long and 16 feet wide. The height of the structure will be approximately 8 feet. Accenting the open spaces near the top of the structure will be festoon string lights. Enclosing the north, east, and west sides of the pergola will be a 42-inch tall, cable rail fence landscaped with vines. The pergola will be visible from Orange Street looking west and from the Santa Fe Depot looking south but will not be visible from Shoppers Lane looking north.

The proposed pergola is a free-standing structure and will not involve the physical alteration of any of the distinctive materials or features of the historic Chamber of Commerce building. Additionally, because the structure is not enclosed with opaque solid walls and is instead relatively open and visually porous, the overall spatial relationships that historically characterized the area between the Chamber of Commerce building and the adjacent Santa Fe Depot will be maintained. Finally, the proposed pergola will not alter the current use of the Chamber of Commerce building and will instead facilitate the continued use of the building as a restaurant. Therefore, the project conforms to Standard 1 of the Standards for Rehabilitation.

2. The historic character of a property will be retained and preserved. The removal of distinctive materials or alteration of features, spaces, and spatial relationships that characterize a property will be avoided.

The proposed pergola will be a stand-alone structure and will not involve the removal of any distinctive materials from the historic Chamber of Commerce building, nor will any of the building's interior space be altered. Although the pergola will partially enclose a 32 foot by 16-foot space of an area that was historically open, it still allows for an adequate open space that provides pedestrian circulation between the Chamber of Commerce building and the Santa Fe Depot, thereby maintaining the spatial relationship between the two buildings. Therefore, the project conforms to Standard 2 of the Standards for Rehabilitation.

3. Each property will be recognized as a physical record of its time, place and use. Changes that create a false sense of historical development, such as adding conjectural features or elements from other historic properties, will not be undertaken.

The project will not add conjectural features or elements that give a false sense of historical development. Therefore, the project complies with Standard 3 of the Standards for Rehabilitation.

4. Changes to a property that have acquired historic significance in their own right will be retained and preserved.

There are no building features that have acquired historic significance since the building's listing in the National Register that require consideration under this rehabilitation standard. Therefore, the project complies with Standard 4 of the Standards for Rehabilitation.

5. Distinctive materials, features, finishes, and construction techniques or examples of craftsmanship that characterize a property will be preserved.

Character-defining features of the Chamber of Commerce building and project activities associated with the features are described below.

Character-defining features	Project plan activities
Gabled red-tile roof with low-pitch and pediment facing the	None
street	
Boxed cornice	None
Freestanding concrete Doric columns with flared bottoms	None
on square bases	
Flat square pilasters with flared bottoms	None
Poured concrete walls	None
Gable ornamentation	None
Double-hung wood sash windows	None

As identified in the above table, none of the character-defining features of the Chamber of Commerce building will be affected by the project. Therefore, the project complies with Standard 5 of the Standards for Rehabilitation.

6. Deteriorated historic features will be repaired rather than replaced. Where the severity of deterioration requires replacement of a distinctive feature, the new feature will match the old in design, color, texture and, where possible, materials.

Replacement of missing features will be substantiated by documentary and physical evidence.

There are no known deteriorated features that will require repair, nor are there missing features that will require replacement as part of the project to construct the pergola. Therefore, the project complies with Standard 6 of the Standards for Rehabilitation.

7. Chemical or physical treatments, if appropriate, will be undertaken using the gentlest means possible. Treatments that cause damage to historic materials will not be used.

The project is limited to the construction a new, free-standing pergola and does not involve the use of chemical or physical treatments on the Chamber of Commerce building. Therefore, the project complies with Standard 7 of the Standards for Rehabilitation.

8. Archeological resources will be protected and preserved in place. If such resources must be disturbed, mitigation measures will be undertaken.

California state law will be followed in the event of an archaeological discovery. The project complies with Standard 8 of the Standards for Rehabilitation.

9. New additions, exterior alterations, or related new construction will not destroy historic materials, features, and spatial relationships that characterize the property. The new work shall be differentiated from the old and will be compatible with the historic materials, features, size, scale and proportion, and massing to protect the integrity of the property and its environment.

The project involves the construction of a new free-standing pergola that will not destroy any of the historic materials or physical features that characterize the Chamber of Commerce building. The pergola will be differentiated from the Classical Revival-style Chamber of Commerce building with its simple modern form. Additionally, its open quality and appropriately sized scale, proportion, and massing will be compatible with the historic building's immediate setting. The pergola's 8-foot height is appropriately scaled well below the 17-foot height of the Chamber of Commerce building, while its 32-foot by 16-foot rectangular plan is appropriately proportioned to the rectangular plan of the historic building. Overall, the design protects the integrity of the historic building and its environment. Therefore, the project complies with Standard 9 of the Standards for Rehabilitation.

10. New additions and adjacent or related new construction will be undertaken in such a manner that, if removed in the future, the essential form and integrity of the historic property and its environment would be unimpaired.

The project involves the construction of a new free-standing pergola that will not be attached to the Chamber of Commerce building. The pergola, if removed in the future, will not materially impair the essential form and integrity of the Chamber of Commerce building. Therefore, the project complies with Standard 10 of the Standards for Rehabilitation.

In conclusion, staff reviewed the proposed scope of work and the submitted plans for consistency with the Secretary of the Interior's Standards for the Treatment of Historic Buildings and Guidelines for Rehabilitation and have determined that the project will be consistent with both the Standards and Guidelines.

C) City of Redlands Historic and Scenic Preservation Design Manual

The project will be consistent with the City's Historic and Scenic Preservation Design Manual. The proposed rehabilitation project will not alter or permanently remove any of the characteristic features of the architectural style that remain on the historical resource.

D) Summary

The proposed rehabilitation project, with the incorporation of standard conditions of approval, will not adversely affect or change the historical resource, nor its context within the District. The scope of work is consistent with the Redlands Municipal Code, Secretary of the Interior's Standards for the Treatment of Historic Buildings and Guidelines for Rehabilitation, the City's Historic and Scenic Preservation Manual, and the Citywide Historic Context Statement.

ENVIRONMENTAL REVIEW

The proposed project is exempt from the requirements of the California Environmental Quality Act's (CEQA) Guidelines pursuant to Section 15331. Section 15331 exempts the maintenance, repair, stabilization, rehabilitation, restoration, preservation, conservation, or reconstruction of historical resources when the project is consistent with the Secretary of the Interior's Standards for the Treatment of Historic Properties with Guidelines for Preserving, Rehabilitating, Restoring, and Reconstructing Historic Buildings.

STAFF RECOMMENDATION

Staff recommends that the Historic and Scenic Preservation Commission approve Certificate of Appropriateness No. 666, subject to the recommended conditions of approval.

MOTION

If the Historic and Scenic Preservation Commission deems it appropriate, staff recommends the following motion:

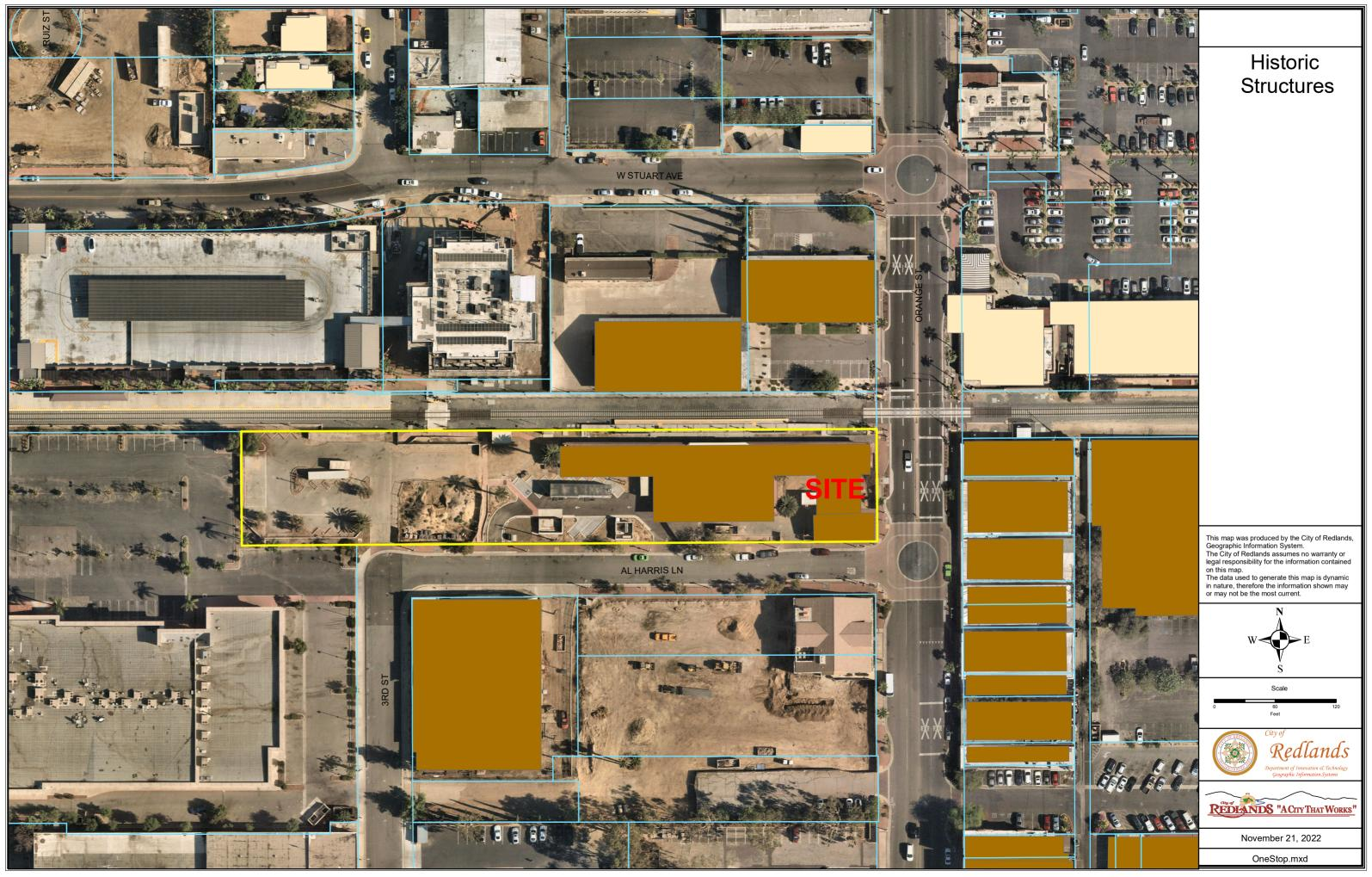
"I move that the Historic and Scenic Preservation Commission adopt Resolution No. 2022-19 and approve Certificate of Appropriateness No. 666, subject to the attached conditions of approval, and find that the project is exempt from environmental review pursuant to Section 15331 of the CEQA Guidelines."

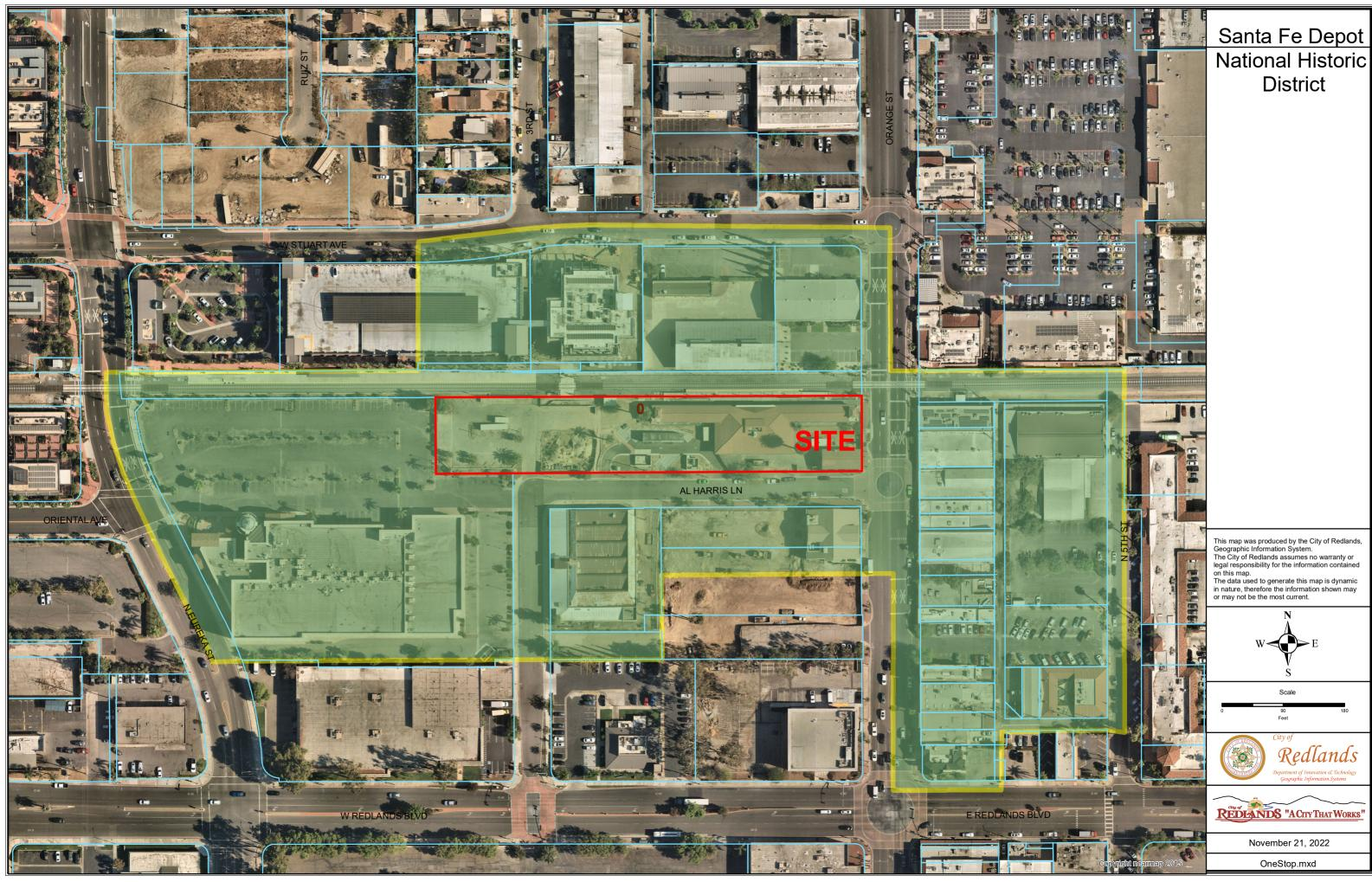
ATTACHMENT A





ATTACHMENT B





ATTACHMENT C



CHAMBER OF COMMERCE FROM ORANGE ST, CA. 1912. A.K. SMILEY HERITAGE ROOM.

PROJECT DESCRIPTION

THE CHAMBER OF COMMERCE BUILDING, LOCATED AT 347 ORANGE ST IN REDLANDS, CA, WAS CONSTRUCTED IN 1912 AND IS A CONTRIBUTOR TO THE SANTA FE DEPOT NATIONAL REGISTER DISTRICT. LOCAL ARCHITECT FRED T. HARRIS DESIGNED THE BUILDING TO EMULATE THE CLASSICAL REVIVAL STYLE OF THE SANTA FE RAILWAY DEPOT BUILDING WHICH WAS COMPLETED ONE YEAR PRIOR. THIS PROPERTY WAS PREVIOUSLY PRESENTED TO THE HSPC IN JANUARY 2021, REGARDING THE DEMOLITION OF THE 1990 ADDITION TO THE CHAMBER OF COMMERCE BUILDING (349 ORANGE ST).

THE PROJECT RECEIVED A CERTIFICATE OF APPROPRIATENESS FOR THE BUILDING REHABILITATION IN NOVEMBER 2021. THIS APPLICATION IS FOR THE FOLLOWING ADDITIONAL WORK:

• NEW FREESTANDING PERGOLA STRUCTURE WITH RETRACTABLE FABRIC CANOPIES NORTH OF THE HISTORIC BUILDING. THE STRUCTURE WILL FEATURE FESTOON OR STRING LIGHTS AND BE ENCLOSED BY A FENCE ON THREE SIDES.



PROJECT TEAM

CLIENT:

PROPERTY ONE, LLC P.O. BOX 7538 REDLANDS, CA 92375 CONTACT: GLENN FEARON (909) 793-2853 EXT 1940

ARCHITECT/CONSERVATOR

ARCHITECTURAL RESOURCES GROUP
360 E. 2ND ST, SUITE 225
LOS ANGELES, CA
(626) 583-1401
CONTACT: JUSTINE LEONG, AIA, LEED B+C
(626) 583-1401 EXT 112
J.LEONG@ARGCREATE.COM
CONTACT: GRACE DAVIS
(626) 583-1401 EXT 102
G.DAVIS@ARGCREATE.COM

STRUCTURAL ENGINEER

STRUCTURAL FOCUS
19210 S VERMONT AVE
BLDG B, SUITE 210
GARDENA, CA 90248
(310) 323-9924
CONTACT: MARIA MOHAMMED, S.E.
MMOHAMMED@STRUCTURALFOCUS.COM

CIVIL ENGINEER

CASC ENGINEERING AND CONSULTING 1470 E. COOLEY DR COLTON, CA 92324 (909) 783-0101 CONTACT: ANTHONY MISTRETTA, PE AMISTRETTA@CASCINC.COM

MEP ENGINEER

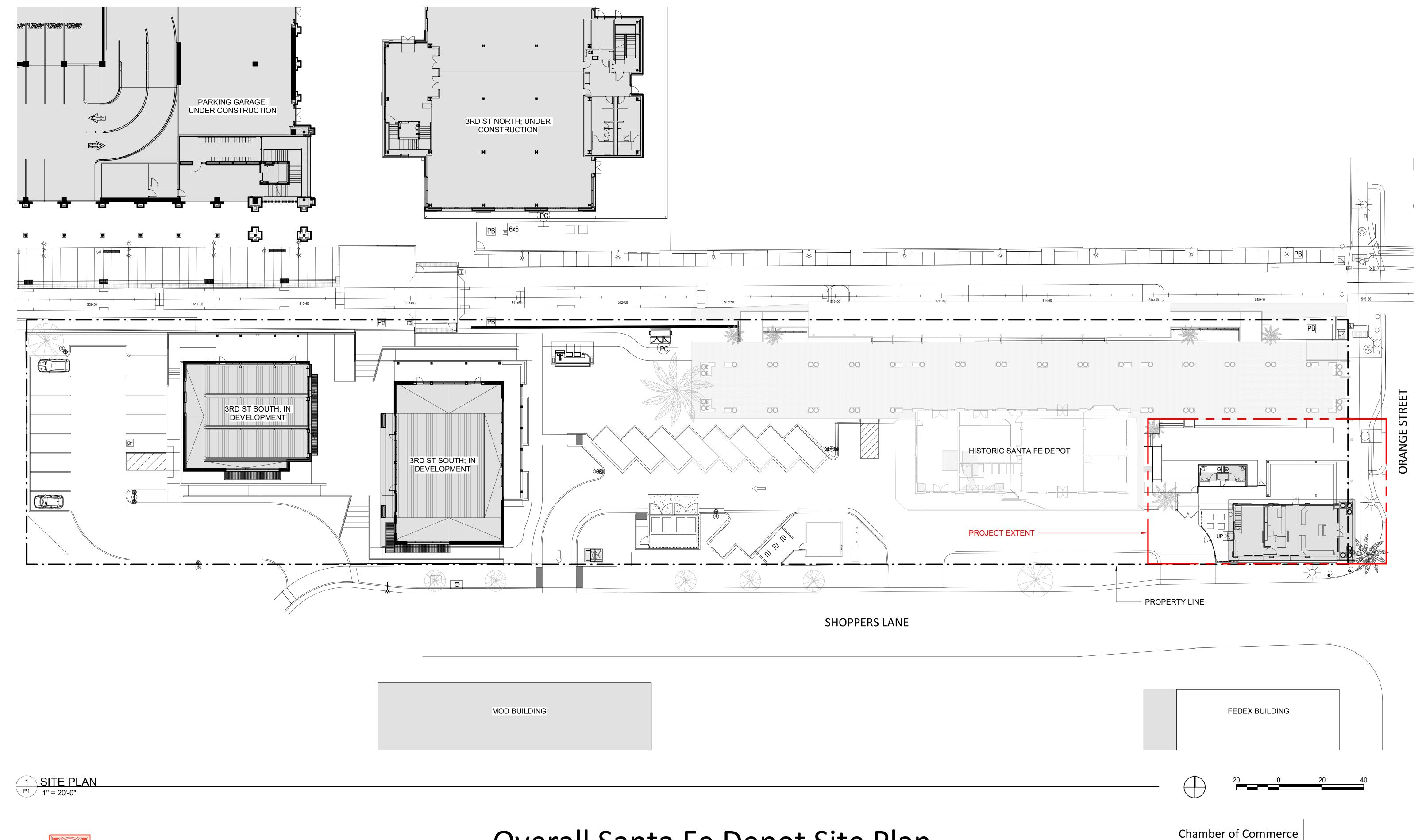
MEP CALIFORNIA
1920 MAIN ST, SUITE 980
IRVINE, CA 92614
(949) 516-6480
CONTACT: HENRIK HERTZ
(949) 516-6482
HENRIK@MEPCAL.COM

FOOD SERVICE CONSULTANT

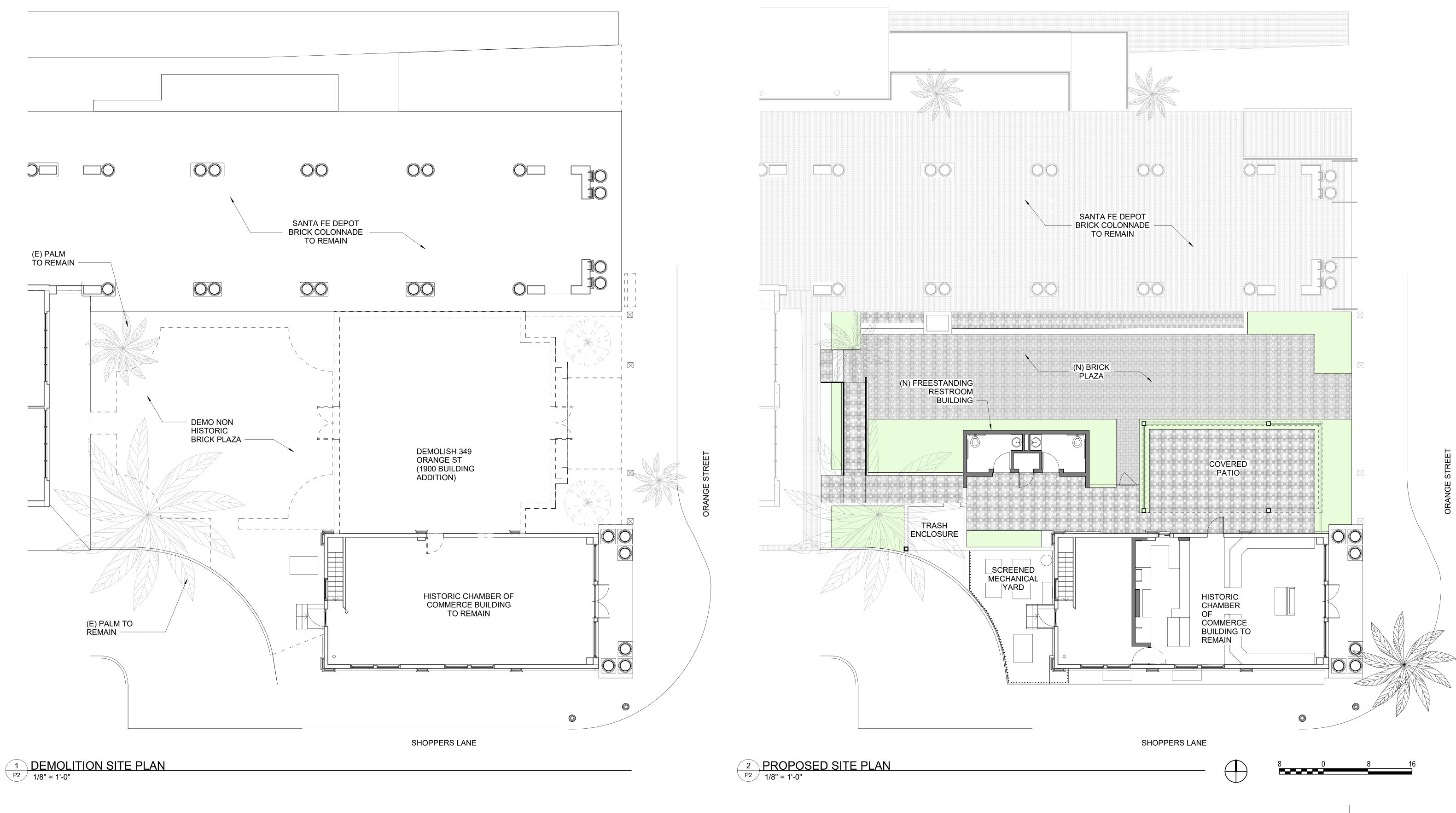
DIELI MURAWKA HOWE
3020 SUNGOLD DRIVE
LAS VEGAS, NV 89134
(619) 285-1189
CONTACT: RICHARD DIELI, FCSI MA MBA
(619) 602-4107
RDIELI@DMHFOODSERVICEDESIGN.COM



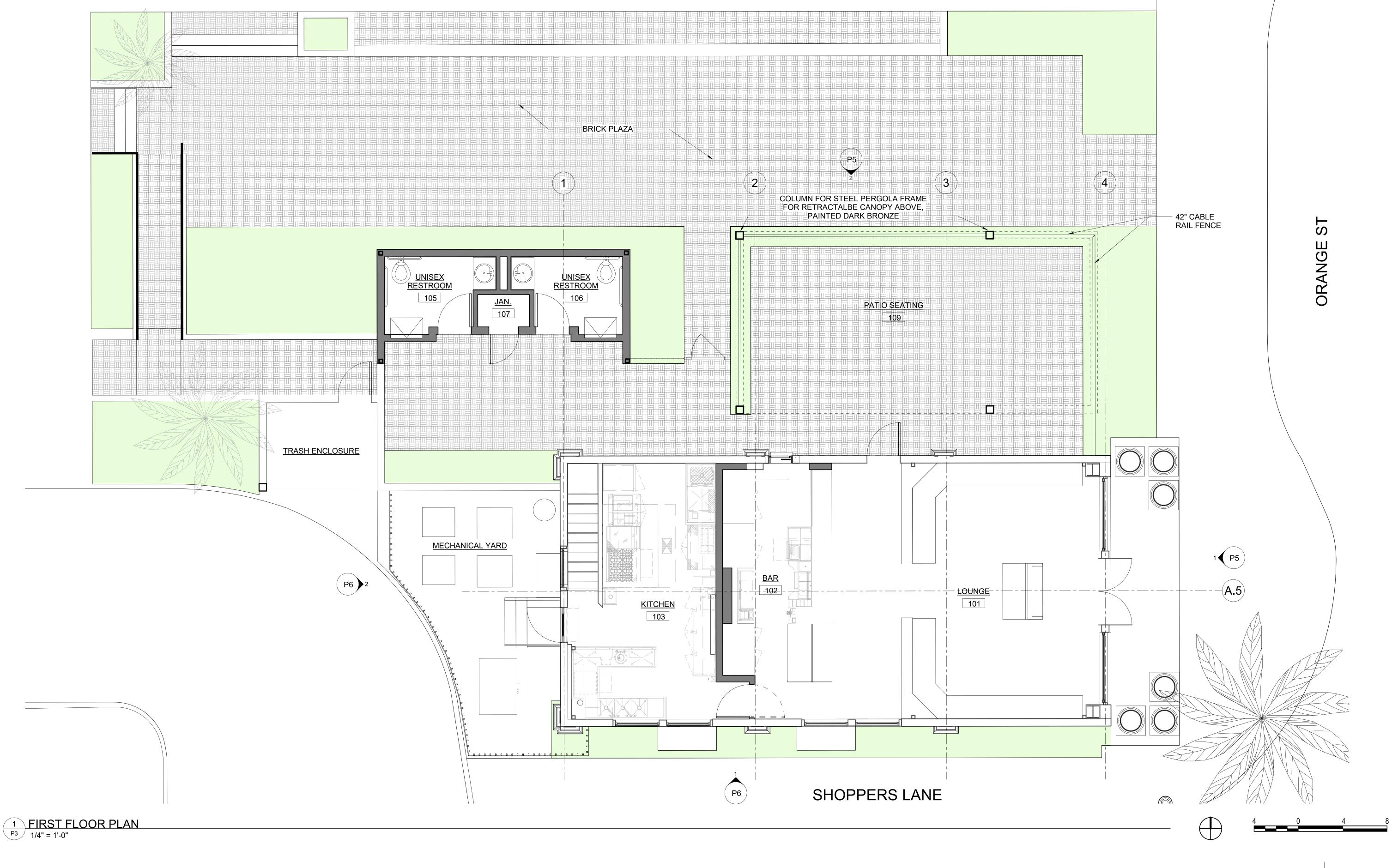
10/28/2022



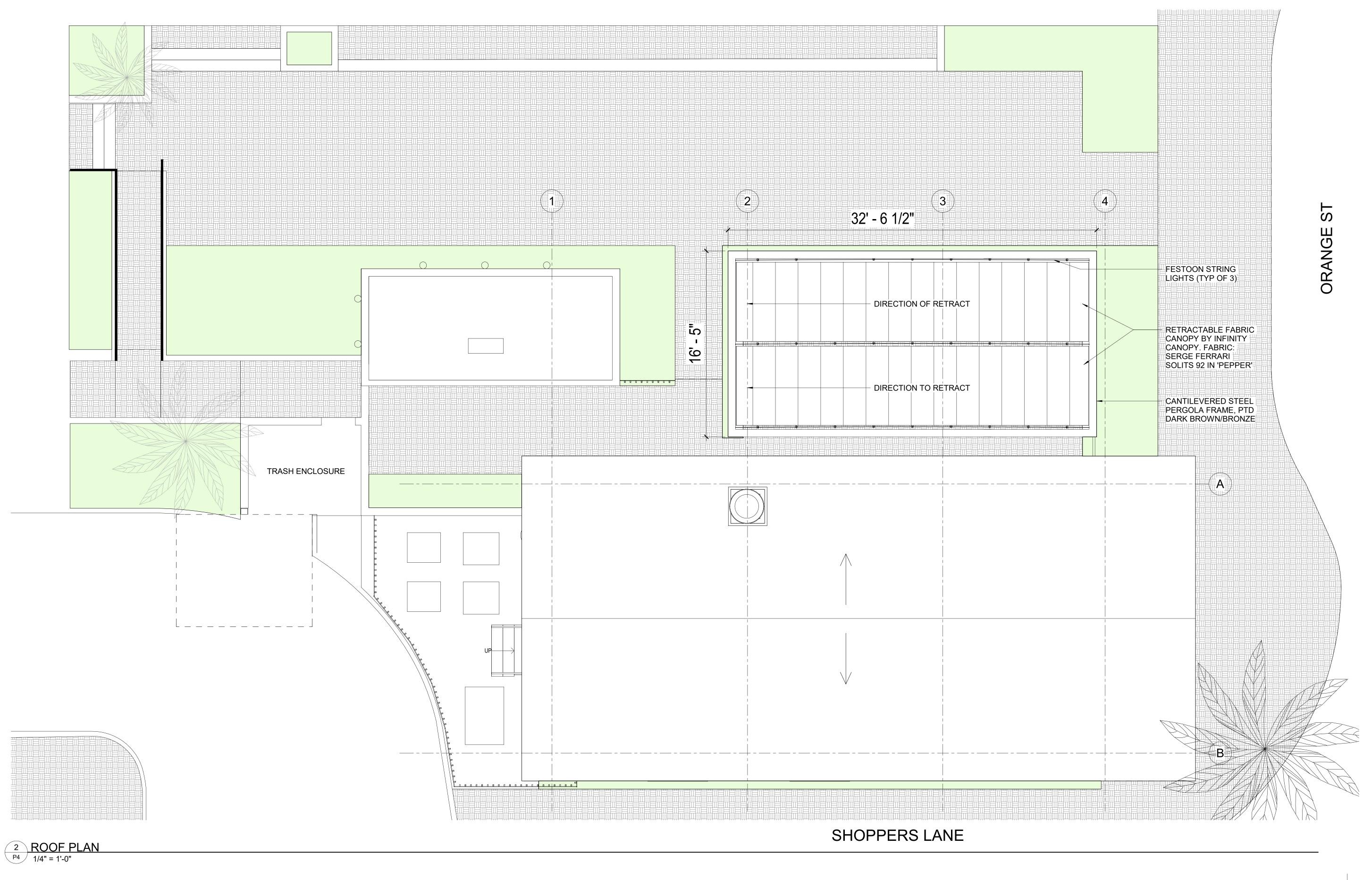






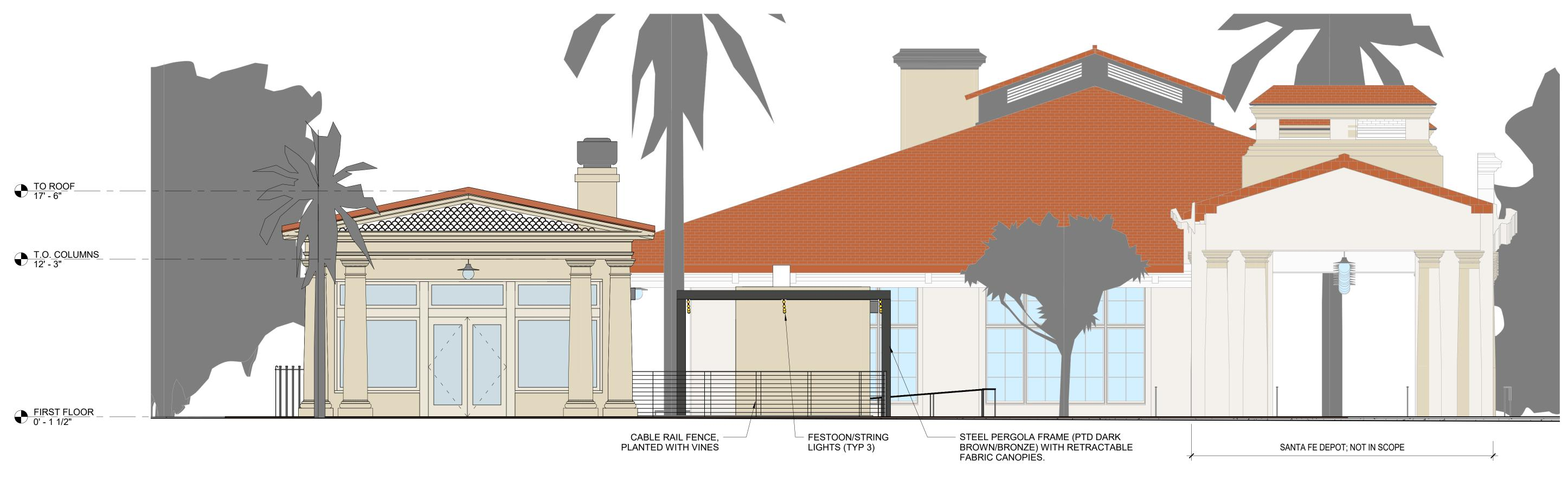








Roof Plan

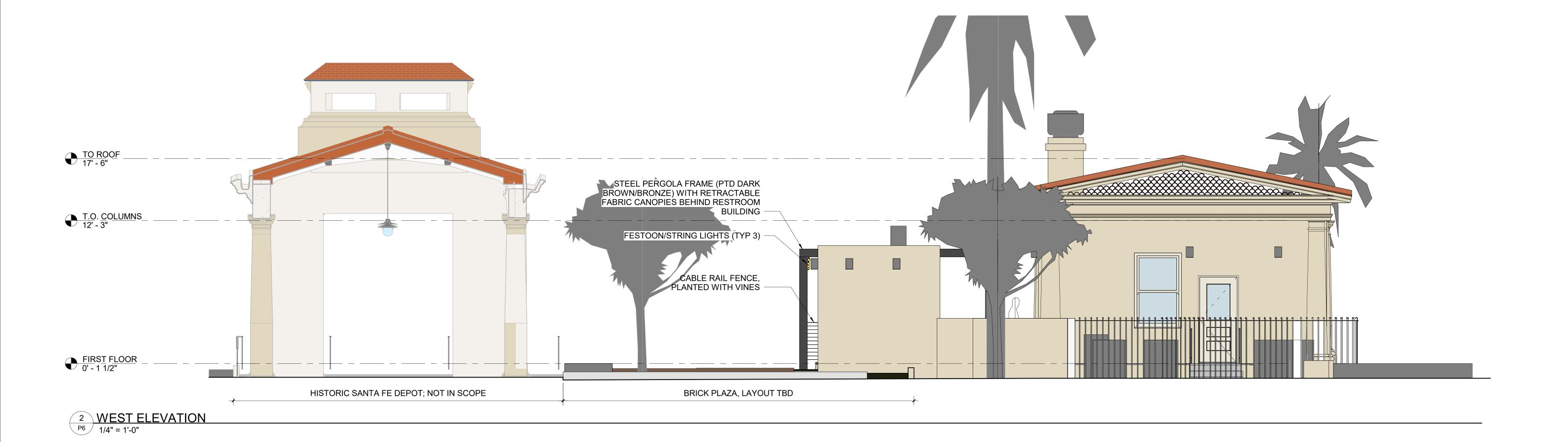


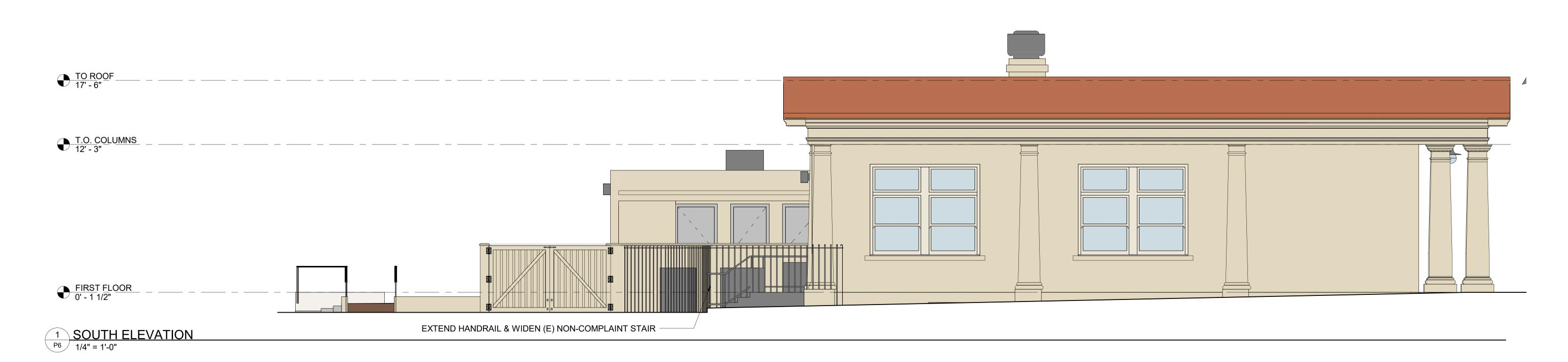
1 EAST ELEVATION 1/4" = 1'-0"













ATTACHMENT D

National Register of Historic Places Registration Form

JUL 1 1 1991 NATIONAL REGISTER

This form is for use in nominating or requesting determinations of eligibility for individual properties or districts. See instructions in Guidelines for Completing National Register Forms (National Register Bulletin 16). Complete each item by marking "x" in the appropriate box or by entering the requested information. If an item does not apply to the property being documented, enter "N/A" for "not applicable." For functions, styles, materials, and areas of significance, enter only the categories and subcategories listed in the instructions. For additional space use continuation sheets

1. Name of Property	The state of the s		
	Santa Fe Depot Distr	i.c.t	
other names/site number	and the same of th	and again the s. and a subfiguration deposits also and a second construction of the second constructio	
dentities, System register to be unabsorbed; butterstrated energy approximate to the second s			
2. Location		To metter Charlester . Service and a service	And the second of the second o
street & number BOUNDED BY	Eureka St., N. 5th	St., Redlands	not for publication
city, town Pedlands /	Blvd., RR trac	k & W. Stuart	Vicinity
siale California code	CA countySan Be	rnardino code 07	1 zip code 92373
		and the second section of the section of the second section of the section of the second section of the section of th	613 7617
3. Classification			
Ownership of Property	Category of Property	Number of Reso	ources within Property
X private	building(s)	Contributing	Noncontributing
X public-local	X district	23	9 buildings
L_ public-State	site	*	l sites
public-Federal	structure	,	structures
	Object		Objects
		23	10 Total
.ame of related multiple property lis	ting:	Number of contr	ibuting resources previously
N/A	And the day way programmer with the control of the delicity of the control of the		ional Register
4. State/Federal Agency Certifi			
a. State / Cueral Adency Certifi	Canon		
Signature of contrying otheral	raceille	Register criteria See	9-11-91
California Office of Hi	storic Procorvation		Date
State or Federal agency and bureau	Storit Treservation		
mentenden veter der der 190 1. Anzeit 1906 in der unter 1900 in der dette der der der der der der der der der de			
In my opinion, the property I me	ets does not meet the Nationa	Register criteria. See	continuation sheet
Signature of commenting or other offic	ial		Date
State or Federal agency and bureau			
5. National Park Service Certific	ation	on-situativesis. "aduluse setus" – ana austrinoprindonational coloridad socialization abuse surface	
, hereby, certify that this property is:	- Marie Arriver and the Committee of Committ	The first distribution of the desired of the control of the contro	and the second s
entered in the National Register.	^		
See continuation sheet.	Cutouisett 1	200	10/29/91
determined eligible for the Nationa	al a second second		10 29 91
Register. See continuation sheet			
determined not eligible for the	design of the case case and delic studies on a fine dome as street, with reality delice as on one of the street	THE CHARGE IS AN EAST MAKE AN AREA OF THE REAL PROPERTY AND AREA OF THE PROPERTY AND AREA.	
National Register.			
and the same of th	HER DESIGNATION AND AND AND AND AND AND AND AND AND AN	manana dia salah dan sa diga yang salah salah diga dan salah salah salah dan dan salah salah salah salah salah	an constitution of the second
removed from the National Registe	er.		
other, (explain:)	ap abitis, i Nationalista	The company of the St.	Plantagarigan (1998) Charles (State Control of Control
	man de parameter de	Minaria - di servedi se meri. Natiki kilakorinia u Kasarakonakiki arkinu kasalinangkon isana bundi interi seli dunek dan	
	* Signature	of the Keeper	Date of Action

6. Function or Use	
Commerce/Business Commerce/Specialty Store Commerce/Organization Commerce/Warehouse Industry/Processing Site 7. Description	Current Functions (enter categories from instructions) 1. Commerce/Business 2. Commerce/Professional 3. Commerce/Specialty Store
Architectural Classification (enter categories from instructions)	Materials (enter categories from instructions)
Late Victorian Late 19th & 20th cent. Revivals	toundation <u>concrete</u> walls <u>brick</u> _iron roo! _asphalt other _steel
	Stucco

Describe present and historic physical appearance.

The district contains thirty two buildings, nine of which do not contribute -either by loss of integrity or by being constructed after the period of significance. One building has recently been lost to fire. Dating from 1888 through 1941, the buildings visually document the district's economic and social booms. Predominately commercial in nature, the district also includes industrial packing houses, other citrus industry related structures and the train station. The depot area evolved from the first "downtown" area at Orange Street and Redlands Boulevard (now demolished) established by the "Chicago Colony" in 1886. A city ordinance, passed in 1888, prescribed that all future downtown buildings be built of brick. Although some facades have changed, the traditional design strength of the commercial facades remains cohesive Most of the buildings are one and one-half stories or two stories in height though there are a few one story buildings. Standing adjacent to each other, block upon block, they form the rhythm of the retail commercial on the east side of Orange Street.

The urban design patterns and physical amenities in the Redlands downtown are like those that existed in many parts of this country before the advent of the regional shopping centers. However, Redlands is fortunate because unlike many other Southern California towns, it still has the citrus commercial core on the west side of Orange. Except for the depot and a few other structures, the architecture is eclectic. It ranges from the late 19th century brick commercial "blocks", and the excellent examples of storefront design such as the Worley Building at 338-340 Orange Street, The Poundstone Hamilton Building/Ralph's Antiques at 342-344 Orange Street, The Redlands City Transfer Building/Lite House at 360 Orange Street, The Pioneer Transfer Building (inlay brick) at 348 Orange Street, and The Packard dealership at 415 Orange Street, to the 19th and 20th century brick packing houses, and from utilizarian architecture with corrugated steel roofs, steel windows to Classical Revival architecture in the Depot and Board of Trade Building. The area demonstrates not only the evolution of a downtown, but also distinctive eras of growth, architecture, and function. Even the new structures in the area are scaled to pedestrians and not the automobile.

National Register of Historic Places Continuation Sheet

Section number	7	Page	1

The alleys behind the buildings on the east side of Orange Street provide not only a unique street circulation system but also a view of the district's industrial and service images. Arched windows, fading signs, exposed pipes, lofts, and heavy wooden or metal doors punctuate the simple brick facades. The alley setback pattern varies with the historic uses of the buildings. Although still in use today, the alleys have been altered very little and are often the clues that buildings with 1940-1960 street faces date to the 1890s.

Even though this area combines the era from 1888-1941 and combines industrial commercial and retail commercial, there are common elements that tie the area together. The scale may be the outstanding feature of the entire area and unlike the rest of the downtown, the street layout design is still the same as it was when Redlands was founded. The use of brick, which was required by ordinance in Redlands, is the material that ties the buildings together. There must have been one brick mason who worked on many of the buildings for there are corbeil parapets on the packing houses as well as The Phinney Block and Ralphs and in both retail and industrial buildings there is also a pattern of utilizing segmental arch openings with radiating brick lentils. Gable roofs predominate in all of the buildings with the addition of monitor roofs, skylights and shed roof wings.

The district remains relatively intact due to a commercial shift South to State Street where a new mall replaced the original downtown settlement. This shift, although scorned by Orange Street commercial and industrial owners, did help preserve the depot area for its future as a historic district.

The city has recently added reproductions of the original Redlands' street lights as well as benches and plantings. These additions add to the pedestrain scale and cohesiveness of the area. Architecturally this area has the components of the 20th century small town. Each era of history is represented. There are architectural treasures that are still functioning or can be adapted to a downtown use. One is charmed with the sense of time and place. The Depot district is an area that tells a story of Redlands growth.

National Register of Historic Places Continuation Sheet

Section number ____7 Page ____2

 Redlands Mutual Orange Company/Packing House 1906 (330 North Fourth Street)

Originally a packing house, the tall, one-story, rectangular brick building at 330 N. Fourth is now sheathed with stucco. section has a low parapet on the North, South, and East. Behind the parapet is a series of corrugated metal, shed roofs that resemble a truncated hip. On the North elevation of this section there are three loading doors and five basement windows. Three of these have segmental arch lintels and all have steel bar grilles. On the East elevation are two arched lintel loading doorways with corrugated metal doors and three segmental arch lintel windows. Two of these have the original paired, wood, double-hung windows with solid arch fill while the third has been remodeled. Next to this window is a single entry door with a molded surround. Covering these openings is a corrugated metal awning roof supported by wood brackets. On the South elevation the brick wall returns partially and has a window matching those on the East. At the end of the return the simpler, working end of the packing house begins. This and the West wall have been partially remodeled but there is still evidence of the typical, wood slat, open wall, storage and work areas. The West side has a shed roof and no parapet and in the center of the building is a two-story tower with a combination of shed and gabled corrugated roof. Some of the walls of this structure are open wood slats while the rest is corrugated.

2. Rettig Machine Shop (205 West Stuart Avenue) 1941

A good example of a 1940s industrial building, the Rettig Machine Shop at 205 Stuart has a rectangular plan and is one-story but tall enough to accommodate a second floor in the North end. The gable on hip roof is of corrugated metal and in the center of the gable ridge is a very low monitor roof that serves as a skylight. The foundation of the building is of poured concrete and except for the South wall it is exposed to a height of about five feet where the wood frame construction begins. The wood frame is sheathed with flat metal siding.

The main entry on the North elevation has been remodeled and has aluminum doors but the rest of the building is in tact although a large post and beam steel shed has been attached to the West wall. Over the entry on the North is a second floor loading door and large, multi-pane, steel, industrial windows on either side extend from the foundation to the eaves. These windows and the others in the building are unusual in that they are fixed but have an open section in the

National Register of Historic Places Continuation Sheet

Section	number	7	Page	3
			, 490	

center. It is difficult to tell if there was originally an awning or hood casement.

The East elevation features an oversize loading door in the center that extends up to the eaves and a large painted sign - RETTIG MACHINE. On either side of the door are industrial windows also extending to the eaves.

The West elevation matches the East and the South has a central loading door and one small window. Only the metal walls are visible here as the ground covers the foundation.

3. J. J. Prendergast Packing House (301 North Third Street) 1903

The former packing house at 301 N. Third is a very tall, onestory, brick building with one large, steeply pitched gable roof facing North and South. The roof is covered with rolled composition roofing. Running almost the full length of the main ridge is a monitor roof with horizontal, wood slat vents running the entire length and a metal roof. It would be a rectangular building except for a small wing on the Northwest corner that has a flat parapet with a rectangular arched corbel band at the top. In the East wall of this wing are three window openings with segmental arch lintels of radiating brick. In the South wall of this wing there is a small segmental arch doorway with radiating brick lintel and a five cross panel wood door. The windows are boarded up. On the East elevation of the main wing are three loading doors with segmental arch lintels. Cement ramps lead to the doors. The eave overhang is very large here and is supported by wood brackets. The overhang is notched to accommodate loading. On the wall at the Southern end of the East elevation is a painted sign. In the center of the South wall facing the railroad tracks is another loading door matching the others.

4. Cope Commercial Company Warehouse/Grigsby Brothers 1889 (21 West Stuart Avenue)

The large brick warehouse building at 21 West Stuart has a rectangular plan and features, on the West end, a basement loading door that allows the rock foundation to show to advantage. This door has a segmental arch lintel. There are two other openings in this wall, the most significant being a segmental arch opening in the gable end. The metal, steeply pitched gable roof runs East to West and has large eave overhangs to cover the wood plank loading docks. Metal tie rods support the eaves. On the ridge are two monitor roofs. The walls of these are metal, multi-paned windows, some of which are broken. Mounted above and spanning between these is a large painted sign - GRIGSBY BROS. Opening onto the North and South loading dock

National Register of Historic Places Continuation Sheet

Section	number	7	Page	4
			3-	

are a combination of loading doors, small doors and windows. The larger loading doors are rectangular with multi-light transoms, but the smaller doors and some of the windows have segmental arch openings with radiating brick lintels.

The secondary building at 21 West Stuart, built in 1912, is a long rectangular, one-story, brick building on a concrete foundation. The bricks were unpainted originally but now have mustard paint. The parapet is stepped on the East and West ends which are the narrow elevations. The brickwork is decorated by corbeled string courses at the top and base of the parapet on all sides. In the East wall are two doorways with segmental arch lintels of radiating brick. These doorways were originally open with sliding exterior barn door closures. One now has a hinge door and a wood filled lintel arch while the other is boarded up. The North wall has a large sliding barn door at the West end and three arched lintel loading doors in the center of the wall. These have been boarded up. A plate glass window on the East end is possibly a later addition. The West and North walls are solid. Two contributing buildings.

5. Packard Motor Company Sales Office (415 Orange Street) 1923

The one-story, reinforced poured concrete, rectangular building at 415 Orange stands alone so that all elevations are visible. The parapet is flat on the sides and gabled on the West and is of concrete block. The main entrance is in an under roof, cutaway entry patio on the Northeast corner. This patio was originally a car entry to the Motor Company. The roof of the cutaway is supported by concrete pillars. An interesting alteration to the pillars is a notch that was cut to accommodate wider cars. On the North side the pillars have solid brackets of concrete at the header. On the front or East elevation are large, plate glass storefront windows with aluminum These replace the original central double doors, stone front windows, and transom. The South elevation has been remodeled and has several entries and aluminum windows. The original elevation had five large industrial windows into the rear garage area and two smaller windows into the front office area. Four large sycamore trees complement this facade. The most outstanding feature of the building is the recently restored brick facade on the East elevation. Light red brick and white glazed bricks are used to create a pattern on the pillars, and on the parapet. The pattern is simple with the white brick outlining the edges of rectangular sections.

National Register of Historic Places Continuation Sheet

Section number 7 Page 5

6. Board of Trade/Chamber of Commerce (337 Orange Street) 1912

A small one-story building next to the Santa Fe depot, the old Chamber of Commerce reflects some of the characteristics of the depot. The gabled roof is covered with red tiles and ends in a low-pitch pediment facing the street. The pediment is filled with clay tile pipe ends. Below the pediment is a boxed cornice supported by six free-standing concrete doric columns with flared bottoms on square These columns stand in groups of threes at either end of the front porch, four facing the street and the remaining two enclosing the sides of the porch. Their orange color contrasts with the cream shade of the buildings poured concrete walls. The large aluminum entry doors and windows on the East elevation are replacements. Additional decoration is seen in the gable ornamentation; a finial at the peak, and ball and pedestals at either end. Flat square pilasters with flared bottoms, (three on each side wall and two at the rear) give the building symmetry and add to its classical flavor. The lower part of the facade is made up of long glass windows and doors. remaining three sides have double-hung sash windows with wood frames. A door in the west wall serves as the rear entrance and is approached by two concrete steps. The building has a concrete foundation and sits over a basement.

7. Santa Fe Railroad Station (351 Orange Street) 1909

The tall, one-story, Classical Revival building has a T-shaped plan formed by a square waiting room/warehouse and a long attached colonnade that parallels the tracks on the North. The foundation, walls, columns and beams are of poured concrete with plaster coating. The roof is covered with flat, red clay tile with decorative red tile on the ridges.

The hipped roof over the waiting room is topped with a low monitor roof and on the South side there is a central, plastered chimney with corbeled top. This section, on three sides not attached to the colonnade has very large eave overhangs with plastered soffit and rafter ends and molded cornice. Hanging from the soffits are distinctive but simple light fixtures that hang on a rigid wrought iron bar with hook holding a metal shade lamp. The West end of this section was designed for baggage and warehouse use while the East end is for passenger and office use. The walls all around are a series of openings between which are wide engaged pilasters with only a slight reveal. The West wall has two large openings that are mostly filled in except for the transom area. The South elevation has two sets of very tall loading doors that reach to the top of the wall. The

National Register of Historic Places Continuation Sheet

doction named ago	Section	number	7	Page	6
-------------------	---------	--------	---	------	---

other set has two pairs side by side. The doors are original with exposed cross bracing over vertical boards. To the East of these doors two sets of tall, multi-paned, wood windows flank double entry doors set in a larger, matching set of windows. These windows are distinctive and are repeated on the East and North elevations. The panes are tall and narrow and there are typically nine in the fixed window and six in the transom except above the door where there are eight. Large sets of matching windows fill the East elevation and the North elevation, which is under the colonnade, mirrors the South with the addition of several small doors.

On the North is a grand plaza, made up of 5,000 bricks, for passenger loading and unloading. Over the plaza the long colonnade is made up of thirty-six Doric columns evenly spaced in pairs. The columns rest on square bases of varying heights depending on the rise of the ground. On the side of the colonnade, the ends and center, are pairs of heavy concrete piers that help support the gable roof and the monitor house at each end. Between the piers at the frieze are molded concrete panels decorated with base relief vegetable designs. the piers are needed for support they are so designed that they serve the secondary function of entry statements at the ends of the colonnade and where the colonnade meets the waiting room. concrete beams, three longitudinal and several cross beams about nine feet apart, also help support the colonnade roof. These are exposed but plastered. The matching monitor structures at each end of the colonnade have low, tile, hip roofs, a molded boxed cornice, and a doorway on the South wall. They are large enough for a person to stand inside.

The ends of the colonnade mirror the Old Chamber of Commerce building to the South with pairs of free standing Doric columns flanking the entry. Above the roof over the columns are large ball finials with square base. The pediment tympanum is recessed. A sign - REDLANDS is carved in the concrete frieze. There is also a painted sign - SANTA FE on the South frieze and a painted Santa Fe logo on the monitor wall.

8. Redlands City Transfer/Lite House (360 Orange Street) 1906

The two-story, rectangular building at 360 Orange retains much of its original character. The West or front facade has been stuccoed but the detailing of the brick work is partially evident. At each corner of the facade is a square pilaster that rises above the flat parapet each having a corbeled top. Along the cornice are four corbeled brackets. The second story has five segmental arch openings with wood, single-pane, double-hung windows. A string course runs the width of the facade under these openings. The store front has a

National Register of Historic Places Continuation Sheet

	Section	number	7	Page	7
--	---------	--------	---	------	---

recessed entry with a wood and glass door in the center and large plate glass windows with wood frames on either side. At the outside corners of the recess are thin, wood, engaged columns. Above, a transom extends across the entire front. The transom glass has been painted. Projecting over the sidewalk above the transom is a can neon sign "LITE HOUSE".

The building is the last in a row of storefront buildings that ends at the railroad tracks so that the North elevation was designed to be exposed. A painted sign fills the wall. It is faded but the words - FOWLER TRANSFER CO., WAREHOUSE & STORAGE, and HOUSEHOLD GOODS can be seen, as well as a Wrigley's Spearmint Gum sign overlayed diagonally. In the lower wall are three large and two small windows.

The top of the South elevation has a similar sign and can be seen

from Orange Street as the attached building is one story.

The East elevation on the alley is brick but the lower wall has been stuccoed. The parapet has one step and just beneath it is a small painted sign - FOWLER TRANSFER CO. There are three windows above with segmental arch lintels of radiating brick, projecting brick sills and single-pane, double-hung windows. On the ground level is a large loading entrance flanked by similar windows. The door also has the arched lintel with radiating bricks.

Pioneer Transfer (348 Orange Street) 1897

The one-story building at 348 Orange has five storefront sections divided by piers. The recessed entry occupies the second section from the left. The transom area does not recess but is flush across the entire front. It has been covered temporarily with vertical siding. The last two sections to the right have been altered. One with a roll-up aluminum door and the other with a wood siding door. are storefront, plate glass windows to the left and right of the entry. These and the entry door are aluminum frame. The main feature of this building is the brick inlay work on the parapet and piers. The parapet is divided into three sections that have a diamond pattern of white enameled bricks. Above these panels is a white brick string course. The six piers are outlined with the same bricks.

The East elevation faces the alley and is brick with a four stepped parapet. A string course outlines the top of the parapet. There is a large loading door with a concrete lintel, a pedestrian door and three large windows that have been boarded up.

National Register of Historic Places Continuation Sheet

Section number ___7 Page ___8__

10. The Palace Livery Stable (346 Orange Avenue) 1908

The rectangular, one-story building at 346 Orange does not follow the typical storefront pattern of the rest of the block as it was originally a livery and feed building. There is one large carriage size entrance on the front elevation. To the right is a large vertical opening with a segmental arch lintel of radiating bricks and a projecting brick sill. To the left is a larger square opening with a projecting brick sill. Both openings are boarded up. Originally the left window matched the one on the right and the livery door had an arched lentel. Decorative interest is added to the painted brick facade by the intricate string course at the top of the parapet, and the crenelated corners.

The East elevation facing the alley is unpainted brick with two large openings with segmental arch lintels with radiating bricks and projecting brick sills. Both are boarded up. On the right side is a large loading door. Over the right half of the building is a second story section with walls and a gable roof of corrugated metal. From the exterior it does not appear that the front and rear loading or carriage doors are on axis.

- 11. The Poundstone and Hamilton Building/Ralph's Antiques 1898 (342-344 Orange Street)
 - T. Fulkerson Hardware (342 Orange Street)
 - W. N. Kline & E. J. Underwood Tinners (344 Orange Street) (342-344 Orange Street Ralph's Antiques)

The rectangular building at 342-344 Orange is one of the last classic storefronts left in Redlands. The one-story building is of the original brick and has two storefront entrances set back within the facade. The entry doors have nicely detailed wood molding and a large, single-pane transom above. One door is the original wood frame but the other has been replaced. There are decorative iron columns with capitals that define the outside corners of the recesses, and octagonal multi-light transom windows above the plate glass storefront windows. There is a central brick pier and a brick base beneath the windows. The transom returns with the entry recess. The brick parapet has one large center step. The cornice is relieved by a decorative arch corbel table, four rounded crenelated corners, and a quarter round of brick work in the angle of the step. A narrow, vertical neon sign projects at the top of the parapet.

The building as seen from the East, facing the alley seems to have two sections. The North half has a flat parapet, is unpainted brick and has a loading door flanked by two large windows. The

National Register of Historic Places Continuation Sheet

Castiani		7	m	O
Section	number	,	Page	7
				AND AND ADDRESS OF THE PARTY OF

windows and door have segmental arch lintels of three row radiating brick. The south half is lower with a corrugated shed roof and stuccoed walls.

12. The Worley Building (338-340 Orange Street) 1892

The grey brick facade of this two-story building at 338-340 Orange represents a remodel of 1917. The ground floor facade was further remodeled with stucco and during the 1950s new doors and windows were added so that any reference to an earlier period is gone. There are three entrances. The second story has four large, single-pane, wood sash, double-hung windows with vertical brick lintels and header course surrounds. A string course creates a continuous sill and there is an additional header course at the lower parapet line. At the corners above the sill the brick work creates the look of engaged pilasters. In the center is a wide parapet step in which a red brick inlay sign reads, WORLEY BLDG. Aluminum awnings have been added.

The East facade facing the alley is two-story brick with a single step parapet with a string course at the top. An unusual feature is a large second story loading door. Above the door is a large wood beam that supports a loading pulley. This door and two small windows on each side have segmental arch lintels of radiating brick. The windows have projecting brick sills and single-pane, wood sash frames. This design is repeated in one pedestrian door and three windows on the ground floor where there is also another loading door and simpler pedestrian door.

13. Beacon Printery (336 Orange Street) 1902

The one-story, rectangular building at 336 Orange is composed of stucco over brick. A molded band at the top of the flat parapet may be a brick string course under the stucco. The storefront may be the original configuration with a recessed central entry and plate glass windows, although the tile under the windows may be a 1920s or 1930s addition. An aluminum awning covers the storefront and individual letters mounted on a double rail compose the parapet sign - BEACON PRINTERY.

The East elevation faces the alley and is of unpainted brick. There is a loading door on the left and a recessed entry with segmental arch and radiating brick lintel on the right. In the entry is a cross panel wood door. There is a brick string course at the top of the parapet.

National Register of Historic Places Continuation Sheet

Section number ____7 Page ____10

14. Hamilton Block/Carlson Hardware (330-332 Orange Street) 1888

The two-story building at 330-332 Orange has kept much of its original character even though it has been covered with stucco. At the top of the front parapet is a band that is probably a double string course under the stucco. The side walls have a rounded corner where they meet the parapet. The three matching windows on the second floor have paired, wood sash, single-pane, double-hung windows set in an opening with a segmental arch, decorative molded arch trim, and projecting sills. Above a flat awning on the ground level is a transom that has been covered. Beneath the awning the storefront was remodeled in 1925 but may have been built around the original iron columns.

The East elevation on the alley is painted brick with a loading door in the center and wood, eight-pane windows on each side with rebar grilles and concrete lintels.

On the top of the South elevation is a painted sign - Carlson Hardware, and three windows.

15. E. I. Martin Home and Nursery (328 Orange Street) 1902

The small, one-story, rectangular building at 328 Orange has been stuccoed all around over the original brick. The storefront windows and door have been replaced with aluminum, so that the original character has been lost, except that the storefront pattern and roof line does contribute to the rhythm of the streetscape. On the South elevation three segments and window openings have been boarded up. It could be restored to its original appearance. Non-contributing.

16. Phinney Block/Joe Greensleeves (220 Orange Street) 1892

The imposing two-story red brick building built as the Phinney Block has a narrow facade facing Orange and a longer exposed facade on the North side. The South side is attached to the next building.

The parapet is a main feature having three raised pediments, one in the front and two on the North side. The pediments have a corbeled base and the parapet between the pediments has corbeled brickwork. Beneath the front pediment are individual letters reading - Phinney Block. The second story has four windows in the front and eight matching windows on the North side. They have exaggerated rectangular vertical openings with decorative brickwork lintels. The wood windows have either single-pane, double-hung sash or multi-light sash above. A few have a single pane with a multi-light transom. A corbel table forms a continuous sill under all of the windows. On the ground floor is a main door and secondary door facing the front with a wood paneled

MARKET CONTRACTOR

NATIONAL REGISTER OF HISTORIC PLACES CONTINUATION SHEET

Section number 7

Redlands Santa Fe Depot Dist Page 11

entry. On the South are three eyelid, fixed pane windows placed high in the wall and a large plate glass window with a rounded arch fixed transom. The base of the building on the North is plastered.

The East elevation on the alley is brick and a second story entry door with segmental arch, radiating brick lintel can be seen beyond a shed roof addition that extends to the alley edge.

17. The Gregg Block (216-218 Orange Street) 1888

The two-story, rectangular brick building has been covered with stucco and encloses two storefronts. Between the storefronts is a door leading to the second floor where once were shop owner apartments or offices. The building maintains more of its original appearance on the East elevation, but in total, has lost integrity. Non-contributor.

18. Levine's (208 Orange Street) 1894

The one-story storefront building has been completely altered. Stucco and flagstone cover the original brick. The flat parapet and storefront pattern are not inconsistent with the rhythm of the streetscape. The East elevation on the alley has been altered. Noncontributor.

19. Hamilton Block (206 Orange Street)

The one-story, storefront building at 206 Orange has stucco and flagstone covering the brick facade. The storefont and parapet pattern are compatible with the rhythm of the street. The East elevation on the alley has been altered. Non-contributor.

Haight Packing House/Mitten Display Sign 1890 (345 North Fifth Street)

This two-story warehouse building at 345 North Fifth is one of the most monumental in Redlands. It is a red brick, rectangular building and stands alone, except that a Quonset hut addition covers about one half of the South elevation. At the gable ends on the East and West is a pitched parapet with a square step at the top. At intervals along all of the walls are engaged pilasters -- seven at the gable ends and about ten on the sides. The North and West ends have

National Register of Historic Places Continuation Sheet

Section number ____7 Page ____12__

corrugated, shed additions on the ground floor. There is a high rectangular window between each pilaster on the side walls. The main entry is on the East where, on the ground level, there is a door and a double-hung window in each of two wall sections between the pilasters, and a pair of double-hung windows in two sections. In a fifth section is a raised window and below is a loading door to the basement that is now unusable because of the reconfiguration of the street. The window openings have segmental arch lintels of radiating brick and the doors are solid wood with a round window.

On the South in the second wall section from the East is a loading door and platform. It is at this point that the addition begins.

The addition is a double Quonset hut with the ends facing East and West. At the South end is a brick wall with parapet and two large, multi-pane wood windows. The East wall of this addition has bricked-in, two large windows, or loading doors, a door and smaller window. There is remaining an entry door and three windows with a shed roof over the windows.

21. Hall of Justice (215 North Fifth Street) 1935

The one story, rectangular building at 215 North Fifth has a center courtyard, a truncated hip roof, and has been covered with a new coat of stucco. The red tile roof has a very small overhang above a molded stuccoed cornice band. The plate glass windows on the East or front elevation as well as those on the North and South, are fixed. On the East is a wide recessed, under roof entry porch that includes a stucco balustrade and two three-light oak doors. Just above the entry is a sign debossed in the cement header - HALL OF JUSTICE. Some of the windows on the sides have been boarded up.

22. H. Jacobson's Warehouse 1894 (rear building West of 215 North Fifth Street)

The one-story, rectangular, building West of 215 North Fifth is red brick with a double stepped parapet topped by a header course on the North and South. These elevations are identical with radiating brick around a large rounded arch carriage entry in the center and a window opening on each side with segmental arch lintels of radiating brick. The window openings are boarded up on the North and closed in with cement block on the South. Above the doors is a pair of rectangular wood vents. The carriage doors on the North have double cross bracing and diagonal paneling and appear to be original.

NPS Form 10-900-a (86 - 86)

OMB Approval No. 1024-0018

United States Department of the Interior National Park Service

NATIONAL REGISTER OF HISTORIC PLACES CONTINUATION SHEET

Section number 7

Redlands Santa Fe Depot Dist Page 13

23. Gregory Packing House 1903 (Oriental Avenue West of 301 North Third Street)

This building has recently burned down and is no longer a contributor. A description is provided here as a record of its existence. This former packing house was situated West of, and partly attached to the packing house at 301 N. Third. The main section was rectangular and built of brick and had a steeply pitched gable roof running North and South. Centered in the South wall facing the tracks was a large loading door. In the peak of the North gable end was a round vent and below it a painted sign. The lower part of this wall could not be seen because of a shed roof, open slat wall wing that covered most of the wall and projected North. Where this wing met the wall was a small flat roof section between this wing and 301 N. Third. Attached to the West wall of the shed wing was a lower shed that also had open wall construction. Non-contributing site.

24. Quality Slacks of California (225 Oriental Avenue) 1946

The one-story plaster building has a flat roof and a low flat parapet. On the front or North elevation is a central, recessed entry leading to double wood doors. Above is a transom flush to the front wall. The transom and large windows on each side of the entry are metal casement mindows typical of industrial buildings of the period. These windows are repeated on the East and West sides. On the top of the roof is a saw tooth light scoop. Non-contributing because of construction date.

25. (202-204-208 Oriental Avenue) 1907

Three gable roofed, rectangular warehouses. The one on the South is all wood vertical siding with a corrugated metal roof. The one in the middle is wood, vertical siding with the front faced with corrugated metal and the third is presumably wood but is now completely covered with corrugated metal.

The buildings are all raised on wooden bracing and do not have foundations. There are platforms and sliding platform doors on all of the buildings. 3 contributing buildings.

NPS Form 10-900-a (86-86)

OMB Approval No. 1024-0018

United States Department of the Interior National Park Service

NATIONAL REGISTER OF HISTORIC PLACES CONTINUATION SHEET

Section number 7 Redlands Santa Fe Depot Dist Page 14

26. Redlands Fruit Association Warehouse (241 Oriental Avenue) 1908

Rectangular one story clapboard building with corrugated metal roof on a partial concrete foundation. This utilitarian agricultural building has boarded up windows on the West side, a single platform door on the South side and two platform doors, one large and one small, on the East side. Both gable ends have extended rafters and horizontal louvered vents in the gable tips.

27. 203 Oriental Avenue ca. 1950

A one story rectangular succo house with aluminum windows. Non-contributing.

28. 1 East Redlands Boulevard

A one story office building built since 1960. Non-contributing.

29. 333 Orange Street

A large bank building built in the 1980s with columns and tile roof. Non-contributing.

30. Partially constructed new building between 337 and 351 Orange Street. Non-contributing.

8. Statement of Significance		
Certifying official has considered the significance of this property	y in relation to other properties: tatewide Docally	
pplicable National Register Criteria XA BXC]0	
Criteria Considerations (Exceptions)	D DE DF DG	
Areas of Significance (enter categories from instructions) Architecture Commerce Industry	Period of Significance 1889-1941	Significant Dates
Transportation	Cultural Affiliation N/A	
Significant Person N / A	Architect/Builder	

State significance of property, and justify criteria, criteria considerations, and areas and periods of significance noted above.

The Redlands Santa Fe Depot District is significant for the following reasons:

- The district has retained its integrity from the period of significance as one of the economic hubs of Redlands.
- 2. The district strongly conveys a sense of time and place as the commercial heart of the City of Redlands.
- 3. The district represents the major phases of urban development in the local community from the 1880s through 1941. The district continues to be a significant commercial center to this day, however, since exceptional significance has not been established, the period of significance ends at 1941, fifty years ago.
- 4. The district constitutes a significant architectural assemblage containing numerous individually distinguished buildings and the works of notable local architects and designers.

The development of The Redlands Depot District was influenced by its proximity to good roads, Orange Street and Redlands Boulevard (Highway 99), and the location of the Santa Fe Railroad tracks, the Southern Pacific tracks, and the streetcar tracks. It was within easy access, whether by carriage, automobile, or streetcar, to the early residential areas of Redlands. During its growth, the entire depot area has maintained its scale, architecture, and proprietor businesses. Most of the early commercial and industrial structures in the area remain and have important architectural and historical value. The Redlands Depot District, which is at the heart of Redlands' downtown, still fulfills the requirements of a small town downtown. It is more than just bricks and mortar, more than just a shopping center. It was and is the center of the community.

1

National Register of Historic Places Continuation Sheet

Section	number	8	Page	_1
---------	--------	---	------	----

The district exhibits the variety of industries, services, and businesses that comprise a downtown. Within the district we find 215 Fifth Street that was built as a courthouse and is now a data processing company; 337 Orange Street that was the Board of Trade/Chamber of Commerce, and is now being adapted to a new use; 360 Orange Street which was a transfer company, and is now Lite House; 346 and 348 Orange Street that were livery stables and garages; 330 Orange Street that has been a hardware store for over forty years; 208 Orange Street that was a meat market and later a tailor and clothing store; 415 Orange Street that was an automobile dealer, and is now a florist; and 206 Orange Street that was an automobile dealer, and restaurant and is now a realty. Although uses have changed over the years, the downtown is still a vital area showing distinctive eras of commercial use.

The focal point of the district, historically and architecturally is the Santa Fe Depot. This Classical structure is actually the third railroad station in Redlands. Designed by Bakewell and Brown, and constructed by F. O. Engstrom in 1909, it replaced the original 1888 wood depot. Redlands was actually founded in 1881, but development was spurred by the rate war between the Santa Fe and Southern Pacific Railroads. The Southern Pacific Depot was built on Orange Street just north of Redlands Boulevard in 1898 and demolished in 1968. original Santa Fe station was one of dozens built by the railroad to display settlements along their newly acquired route. The Redlands Board of Trade/Chamber of Commerce urged The Santa Fe to build a "better" station since five trains daily arrived in Redlands over the Santa Fe line. A \$32,000.00 building permit was issued for the building and it was completed by April, 1910. The station looks today almost the same as when it was built, yet there has been no passenger service there since 1938. The tracks have been used for freight service and there is now talk of resuming commuter passenger service on the Santa Fe Route between San Bernardino and Los Angeles.

At one time the Pacific Electric commuter Railroad tracks intersected the Santa Fe tracks on Orange Street and passengers for that line could also use the depot. The depot is now listed as a California point of Historical Interest.

National Register of Historic Places Continuation Sheet

Section	number	8	Page	2
20011011	1101111001		. 090	

The other components of an original orange empire (now Inland Empire) downtown, are the citrus packing houses and agricultural implement headquarters. Redlands probably has the largest array of citrus related buildings left in Southern California. Twenty- six packing houses operated in the Redlands area during the heyday of the navel orange industry. Redlands was a citrus town and the orange industry was the foremost income for the town. Citrus began to decline in the 1950s as land value rose and subdivisions supplanted the orchards. The packing houses represent one of the best visible links to Redlands' citrus heritage. Nine packing houses remain between the Southern Pacific right-of-way and the Santa Fe tracks. Their location was strategic to ensure competitive prices from the railroads. nine remaining packing houses are excellent and unusual examples of industrial/commercial architecture. In a downtown where the major industry was citrus, the packing houses were a vital part of the downtown organism.

Three of the remaining industrial buildings, 202-204-208 Oriental Avenue were part of the original Redlands Chinatown. The Chinese were brought to the area by the railroads in the late 1800s to help construct the lines. By 1922 Redlands Chinatown had disappeared and the buildings were adapted for citrus related uses.

The Redlands area was a leader in the cooperative marketing movement for the California citrus industry. It was the first town to develop an association of growers (1888). Citrus growers worked through associations and then cooperation among associations resulted in an exchange which acted as a broker for the associations in selling the fruit. Over the years there were sixty-six growers, twenty-nine Associations, and five exchanges.

Redlands was one of the leaders in the water supply development and formation of the citrus business in California. Many easterners were lured to Redlands by the promise of profitable investment in orange groves and a plentiful supply of water. Bear Valley Dam, built in 1884 by one of Redlands' founders, Frank Brown, was also a great achievement for Redlands. It did and does provide a reliable source of water for the urban city as well as agriculture. Brown selected Bear Valley as the site for the reservoir, organized a company to buy the land, and built a dam. A Yale engineering school graduate, he conceived a single arch, masonry dam of granite. The dam, which cost \$75,000.00 was to become one of the engineering marvels of its time.

National Register of Historic Places Continuation Sheet

Section number	8	Page	3
Cochon Hambon		1 ago	

The Depot area also brings to light the importance of some of Redlands' early citizens. M. M. Phinney, citrus grower and entreprenuer, planned and financed most of the buildings on the west side of Orange. Phinney came to Redlands in 1890 and established himself as a business leader and major planner of Orange Street. Several of the brick buildings in the district were built by the Taylor brothers who owned the brick yard in Redlands. Arthur Gregory, who built the brick packing house on Oriental just west of 301 North Third Street established The Gregory Fruit Company in 1903 which was housed in several Redlands packing houses. The Prendergast packing house at 301 North Third Street was built by J. J. Prendergast in 1903. Prendergast was the father of Lucretia Moore, wife of the first publisher of the Redlands Daily Facts. Judge I. W. Gregg of San Bernardino invested in the Gregg block during the boom years. 21 West Stuart, the first Redlands Warehouse, was built by prominent Redlands pioneers, Wilbur N. Chamblin, and his partner James S. Edwards. Edward's daughter Charlotte was married to Watson Hamilton who built The Hamilton Block at 330-32 and 342-44 Orange Street.

	V Con continued
Previous documentation on file (NPS):	X See continuation sheet
Oceliminary determination of individual tital years	
preliminary determination of individual listing (36 CFR 67)	Primary location of additional data:
has been requested	State historic preservation office
previously listed in the National Register	Other State agency
previously determined eligible by the National Register	Federal agency
designated a National Historic Landmark	X Local government
recorded by Historic American Buildings	
Survey #	University
recorded by Historic American Engineering	Other
Record #	Specify repository:
Necord #	Redlands City Hall
	30 Cajon Street Redlands, CA 923
10. Geographical Data	
Acreage of propertyTwenty (20) acres	
Appropriate the second	Security of the stage of the st
UTM References	
Alillianianiani	-1 111
Zone Easting Northing	B
C	Zone Easting Northing
	See continuation sheet
Verbal Boundary Description	
(see enclosed Boundary Map)	
, ,,,,	
	See continuation sheet
Boundary Justification	
	Dooled Beauty
The boundary includes the Santa Fe Dep	ot, Packing Houses, and Commercial
Buildings that maintain historic integ	rity. The Southern boundary is
North of Redlands Boulevard because hi	storic resources are not present
arong the boulevard. The boundaries w	vere drawn to encompage the amount
number of contributing resources and e	exclude non-contributors
	See continuation sheet
	See continuation sheet
11. Form Prepared By	A DESCRIPTION OF THE PROPERTY
name/title Judy Wright/Mary Stoddard, AECIS	tor
organization Redlands Redevelopment Agency	
street & number 30 Cajon Street	date May 1990 revised July 1991
city or town Redlands	telephone (714) 621-1207
The second secon	state California zip code 92373

9. Major Bibliographical References

National Register of Historic Places Continuation Sheet

Section	number	9	Page	1
---------	--------	---	------	---

Redlands Santa Fe Depot District - BIBLIOGRAPHY

BOOKS AND PAMPHLETS

A <u>Pictorial History of Redlands (1888-1968) and Prospect Park (1878-1968)</u>, A Romance of Civic Achievement, Underwriters: Citrograph Printing Company and The Redlands <u>Daily Facts</u>, Redlands: The Prospect Park Fund of Redlands, 1968.

The Chinese in California, A Brief Bibliographic History, Selected by Hansen, Gladys C., Annotated by Heintz, William F., Richard Abel & Company Inc.

Gottfried, Herbert and Jennings, Jan, American Vernacular <u>Design</u> 1870-1940, an illustrated glossary. New York: Van Nostrand Reinhold Company, 1985.

Moore, William G., <u>Redlands Yesterdays</u>, A Photo Album -- 1870-1920: Moore Historical Foundation, 1983.

Wright, Judy, <u>Claremont:</u> <u>A Pictorial History</u>, "The Early Citrus Industry", pp 87-94, Pasadena: Grant Dahlstrom Inc./The Castle Press, 1980.

REDLANDS CITY PUBLICATIONS

City Directories

Minutes of Historic and Scenic Preservation Commission, City of Redlands, December 4, 1986.

Redlands Building Permit Records

ARTICLES

Brock, James, "Redlands Chinatown and the Mission Zanja Creek Flood Control Project" Prepared for: U.S. Army Corps of Engineer Los Angeles District, March 1988.

National Register of Historic Places Continuation Sheet

Section number 9 Page 2

McDonald, Floyd J. "Fruit Marketing Firms San Bernardino Valley" part one (self published) 1986.

Rust, Irwin W. and Gardner, Kelsey B. "Sunkist Growers, Inc. A California Adventure in Agricultural Cooperation" <u>Farmers</u> <u>Cooperative Service</u>, <u>U.S. Department of Agriculture</u> FCS Circular 27 December 1960.

Walls, Robert N., "The Geary Act and A Labor Crisis in Redlands, California in 1893" A Research Paper Presented to Frederick G. Hoyt, Ph.D., Loma Linda University, La Sierra Campus, May 1972.

NEWSPAPERS

Redlands <u>Citrograph</u>: 5 January 1888; 1917; 12 January 1989. Redlands <u>Review</u>: 1909; 1912. Redlands <u>Daily Facts</u>: 1896, (Special Edition) "Illustrated Redlands".

MAPS

Sanborn Maps, Smiley Public Library, Redlands, California.

ORAL HISTORY INTERVIEWS, CLAREMONT GRADUATE SCHOOL

Dreher, Edward L., Citrus Rancher, 1963. Dreher, Peter J., Early History of Cooperative Marketing of Citrus Fruits.

SURVEY

Intensive architectural survey of Redlands downtown and redevelopment area, conducted 1986-1989, Survey conducted by Judy Wright, preservation planner; Tom Atchley, Redlands historian; areawide survey of architectural and historical resources.

National Register of Historic Places Continuation Sheet

Section number _____10 Page ____1

UTM References

- A 11 482880 3768520
- B 11 483140 3768670
 - C 11 483345 3768660
 - D 11 483420 3768290
 - E 11 482940 3768330

National Register of Historic Places Continuation Sheet

Section number Appendix Page __1___

REDLANDS SANTA FE DEPOT DISTRICT PHOTO INDEX

The following information applies to all photographs of the Redlands Santa Fe Depot District:

- 1. Redlands Sante Fe Depot Historic District
- 2. Redlands, California
- 3. Photographer Mary Stoddard/AEGIS
- 4. Original negatives are located with the Redlands Redevelopment Agency, Redlands, California
- Photo # 1

 Redlands Mutual Orange Company Packing House
 (330 North Fourth Street)
- Photo # 1A elevation Southeast
 Redlands Mutual Orange Company Packing House
 (330 North Fourth Street)
- Photo # 2

 Rettig Machine Shop
 (205 West Stuart Avenue)
- Photo # 2A elevation East
 Rettig Machine Shop (sign detail)
 (205 West Stuart Avenue)
- Photo # 2B

 Rettig Machine Shop
 (205 West Stuart Avenue)
- Photo # 3

 J.J. Prendergast Packing House
 (301 North Third Street)
- Photo # 3A

 J.J. Prendergast Packing House
 (301 North Third Street)
- Photo # 3B

 J.J. Prendergast Packing House (right)
 (301 North Third Street)

 Gregory Packing House (left)
 (Oriental Avenue West of 301 North Third Street)

National Register of Historic Places Continuation Sheet

Section number Appendix Page ___2

<u>Photo</u> # 4	elevation - North Cope Commercial Company Warehouse/Grigsby Brothers (21 West Stuart Avenue)
Photo # 4A	elevation - North and West Cope Commercial Company Warehouse/Grigsby Brothers (21 West Stuart Avenue)
Photo # 4B	elevation - North Cope Commercial Company Warehouse/Grigsby Brothers (21 West Stuart Avenue)
Photo # 4C	elevation - South Cope Commercial Company Warehouse/Grigsby Brothers (21 West Stuart Avenue)
Photo # 4D	(North building) elevation - East Cope Commercial Company Warehouse/Grigsby Brothers (21 West Stuart Avenue)
Photo # 5	elevation - East Packard Motor Company Sales Office (415 Orange Street)
Photo # 5A	Packard Motor Company Sales Office (detail) (415 Orange Street)
<u>Photo</u> # 6	elevation - East Board of Trade/Chamber of Commerce (337 Orange Street)
<u>Photo # 7</u>	Santa Fe Railroad Station (351 Orange Street)
Photo # 7A	Santa Fe Railroad Station (351 Orange Street)
Photo # 7B	Santa Fe Railroad Station (351 Orange Street)

National Register of Historic Places Continuation Sheet

Section number Appendix Page 3

Photo # 7C	Santa Fe Railroad Station (351 Orange Street)	elevation - South
Photo # 7D	Santa Fe Railroad Station (351 Orange Street)	elevation - South
Photo # 7E	Santa Fe Railroad Station (351 Orange Street)	elevation - South (West end of Arcade)
Photo # 7F	Santa Fe Railroad Station (351 Orange Street)	elevation - (detail)
Photo # 8	Redlands City Transfer/Lite (360 Orange Street)	elevation - West House
Photo # 8A	Redlands City Transfer/Lite (360 Orange Street)	elevation - North House
Photo # 8B	Redlands City Transfer/Lite (360 Orange Street)	elevation - East House
<u>Photo # 9</u>	Pioneer Transfer (348 Orange Street)	elevation - West
Photo # 9A	Pioneer Transfer (348 Orange Street)	elevation - West (detail)
<u>Photo # 10</u>	The Palace Livery Stable (346 Orange Street)	elevation - West
Photo # 10A	The Palace Livery Stable (346 Orange Street)	elevation - East

National Register of Historic Places Continuation Sheet

Section number Appendix Page 4

<u>Pho.to</u> # <u>11</u>	Poundstone and Hamilton Build (342-344 Orange Street)	elevation - West ding/Ralph's Antiques
<u>Photo # 12</u>	The Worley Building (338-340 Orange Street)	elevation - West
<u>Photo # 12A</u>	The Worley Building (338-340 Orange Street)	elevation - East
Photo # 13	Beacon Printery (336 Orange Street)	elevation - West
<u>Photo # 14</u>	Hamilton Block/Carlson Hardwa (330-332 Orange Street)	elevation - West re
<u>Photo</u> # <u>15</u>	E. I. Martin Home and Nursery (328 Orange Street)	elevation - West
<u>Photo # 16</u>	Phinney Block (220 Orange Street)	elevation - West
<u>Photo # 17</u>	Gregg Block (216-218 Orange Street)	elevation - West
Photo # 17A	Gregg Block (216-218 Orange Street)	elevation - East
Photo # 18	Levine's (208 Orange Street)	elevation - West
Photo # 19	Hamilton Block (206 Orange Street)	elevation - West

National Register of Historic Places Continuation Sheet

Section number Appendix Page __5

Photo	#	20	elevation - East Haight Packing House/Mitten Display (345 North Fifth Street)
Photo	#	20A	elevation - West Haight Packing House/Mitten Display (345 North Fifth Street)
Photo	#	20B	elevation - South (addition) Haight Packing House/Mitten Display (345 North Fifth Street)
Photo	#	20C	elevation - Southwest (addition) Haight Packing House/Mitten Display (345 North Fifth Street)
Photo	#	21	Hall of Justice (215 North Fifth Street)
Photo	#	22	H. Jacobsen's Warehouse (215 North Fifth Street - rear)
Photo	#	<u>22A</u>	elevation - North H. Jacobsen's Warehouse (215 North Fifth Street - rear)
Photo	#	23	elevation - North Gregory Packing House (Oriental Avenue West of 301 North Third Street)
Photo	#	24	elevation - North and East Quality Slacks of California (225 Oriental Avenue)
Photo	#_	25	chinatown Launderies (202-204-208 Oriental Avenue)
Photo	#	26	elevation - South Redlands Fruit Association Warehouse (241 Oriental Avenue)

National Register of Historic Places Continuation Sheet

Section number Appendix Page 6

	Appendix Page	
Photo # 27	<u>View - Orange Street</u> direction - Southwest Building #s on Map 6 and 7	
Photo # 28	<u>View - Orange Street</u> direction - Northwest Building #s on Map 5, 6 and 7	
Photo # 29	<u>View - Santa Fe Tracks</u> direction - East Building #s on Map 4, 7 and 8	
Photo # 30	<u>View - Depot and</u> direction - Southeast <u>Santa Fe Tracks</u> Building #s on Map 4, 7 and 8	
Photo # 31	<u>View - Depot and</u> direction - Northeast <u>Grigsby Brothers</u> Building #s on Map 4 and 7	
Photo # 32	<u>View - Packing House and Depot area -</u> <u>Orange Street in background</u> direction - Southeast Building # on Map 1	
Photo # 33	<u>View - Packing House area</u> <u>Oriental Avenue</u> Building #s on Map 1, 3 and 25	
Photo # 34	<u>View - Packing House area - Orange Street in</u> <u>background Santa Fe Trail</u> direction - East Building #s on Map 3, 1 and 10	
Photo # 35	<u>View - Packing House area - Third Street</u> Building #s on Map 3 and 2 direction - North	
Photo # 36	<u>View - Orange Street - East side</u> Building #s on Map 8 to 16 direction - Southeast	
Photo # 37	<u>View - Orange Street -</u> <u>East side</u> Building #s on Map 16 to 18 direction - Southeast	
Photo # 38	<u>View - Alley, Orange Street</u> direction - Southwest Building #s on Map 8 to 12	

National Register of Historic Places Continuation Sheet

Section number Appendix Page __7___

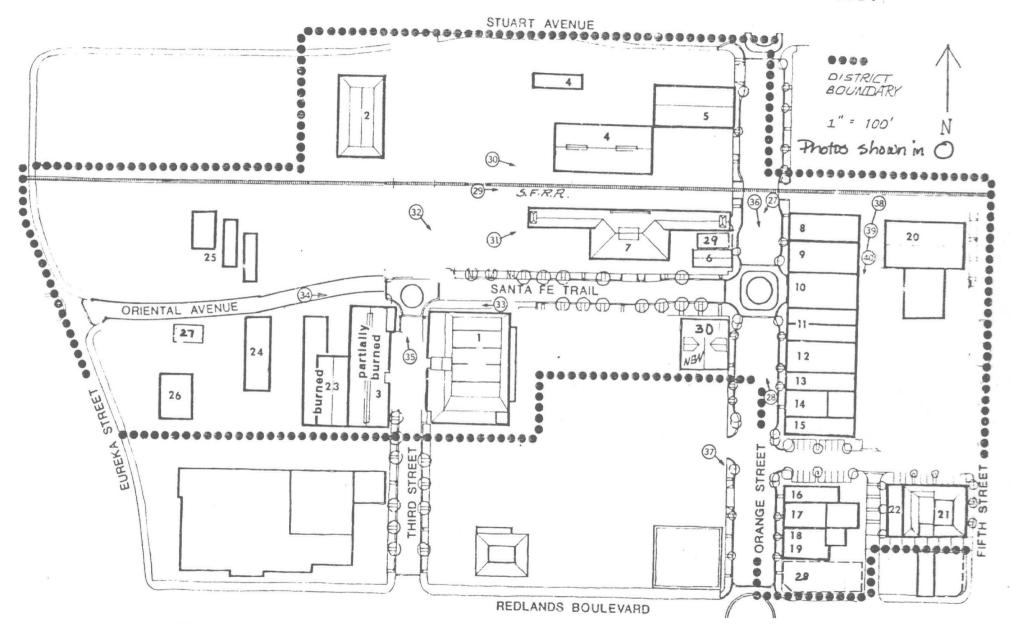
Photo # 39 View - Alley, Orange Street
Building #s on Map 9 to 11

Photo # 40 View - Alley, Orange Street
Building #s on Map 9 to 12

direction - Southwest

Redlands Santa fe Depot District Redlands, San Bennardino Co. California

REVISED MAP 1991



UNITED STATES DEPARTMENT OF THE INTERIOR NATIONAL PARK SERVICE

NATIONAL REGISTER OF HISTORIC PLACES EVALUATION/RETURN SHEET

REQUESTED ACTION: NOMINATION PROPERTY Redlands Santa Fe Depot District NAME: MULTIPLE NAME: STATE & COUNTY: CALIFORNIA, San Bernardino 9/17/91 DATE RECEIVED: DATE OF PENDING LIST: 10/01/91 10/17/91 DATE OF 16TH DAY: 11/01/91 DATE OF 45TH DAY: DATE OF WEEKLY LIST: REFERENCE NUMBER: 91001535 NOMINATOR: STATE REASONS FOR REVIEW: APPEAL: DATA PROBLEM: N LANDSCAPE: N LESS THAN 50 YEARS: N PDIL: OTHER: N N PERIOD: N PROGRAM UNAPPROVED: N SLR DRAFT: Y NATIONAL: REOUEST: N SAMPLE: COMMENT WAIVER: N ABSTRACT/SUMMARY COMMENTS: The Redlands Santa Fe Depot District is significant for its central the in the economy of Redlands. because it send as the Community's commercial but. It also represents a significant Concentration of packing housen, warehouses, sales offices,

RECOM./CRITERIA Accept A+C
REVIEWER Autowielt flee
DISCIPLINE History
DATE 10/29/9

DOCUMENTATION see attached comments Y/N see attached SLR Y/N

area's dependence on Ree cities midustry.

a railroad station, and commercial lividings related to the

CLASSIFICATION	
countresource type	
STATE/FEDERAL AGENCY CERTIFICATION	
FUNCTION	***************************************
historiccurrent	
DESCRIPTION	
architectural classification	
materialsdescriptive text	
SIGNIFICANCE	
Period Areas of SignificanceCheck and justi	fy below
Specific dates Builder/Architect Statement of Significance (in one paragraph)	
summary paragraphcompletenessclarityapplicable criteriajustification of areas checkedrelating significance to the resourcecontextrelationship of integrity to significancejustification of exceptionother	
BIBLIOGRAPHY	
GEOGRAPHICAL DATA	
acreageverbal boundary descriptionUTMsboundary justification	
ACCOMPANYING DOCUMENTATION/PRESENTATION	
sketch mapsUSGS mapsphotographsp	resentation
OTHER COMMENTS	
Questions concerning this nomination may be directe	d to
Phone	
Signed Date	

























































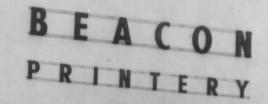
















































































SCOTT PROPERTIES - CALIFORNIA 5122 KESTRAL PARKWAY S SARASOTA, FL 34231

July 12, 1991

Office of Historical Preservation Post Office Box 942896 Sacramento, CA 94296-0001

Attention: Mrs. Kathryn Gualtieri

State Historical Preservation

SUBJECT: Redlands Sante Fe District

Dear Mrs. Gualtieri:

This will certify Scott Properties - California, a Florida general partnership, is the sole owner of the Mitten building (identified as #20 on the Redlands Santa Fe Depot District sketch), located at 345 Fifth Street, Redlands, California.

This will also certify all partners of Scott Properties - California unanimously agree in <u>objecting</u> to the listing of this property.

Sincerely,

SCOTT PROPERTIES - CALIFORNIA

Donald O. Featherman Managing Partner

DOF/ddh

Regina a. Hargreores

NOTARY PUBLIC STATE OF FLORIDA MY COMMISSION EXP. MAY 16,1995 BONDED THRU GENERAL INS. UND. JERRY LEWIS
35TH DISTRICT, CALIFORNIA

COMMITTEES:

APPROPRIATIONS

SUBCOMMITTEES:

HUD-INDEPENDENT AGENCIES

FOREIGN OPERATIONS

LEGISLATIVE BRANCH (RANKING MEMBER)

CHAIRMAN, HOUSE REPUBLICAN CONFERENCE

Congress of the United States

House of Representatives Washington, DC 20515

July 29, 1991

WASHINGTON OFFICE:

ROOM 2312 RAYBURN HOUSE OFFICE BUILDING 202-225-5861

DISTRICT OFFICES:

1826 ORANGE TREE LANE SUITE 104 REDLANDS, CA 92374-2821 714-862-6030 714-792-5901

> BARSTOW, CA 92311 619-256-1523

AUG 0 2 1991

OHD

Kathryn Gualtieri State Historic Preservation Officer Office of Historic Preservation P.O. Box 942896 Sacramento, CA 94296-0001

Dear Mrs. Gualtieri:

I am writing to express my full support of the request submitted by the Redlands Redevelopment Agency (RRA) to declare the Redlands Santa Fe Depot District an historical landmark.

As a resident of Redlands, a city whose considerable growth rate has led to a surge of development activity, I recognize the importance of trying to maintain her heritage. Without a doubt, the Santa Fe Depot District is an intricate part of that heritage. Evolved from the city's first downtown district, an area long since demolished, it stands as a tribute to those early pioneers responsible for the founding of Redlands. Its distinct architectural style is a highlight both for those visiting the city for the first time, as well as for those who live here.

I sincerely hope that the RRA request will meet with your office's full support, for it is imperative that this unique portion of Redlands' history be recognized for its historical significance.


Sincerely yours,

mber of Congress

JL:mm

OFFICE OF HISTORIC PRESERVATION DEPARTMENT OF PARKS AND RECREATION

P.O. BOX 942896 SACRAMENTO 94296-0001 (916) 445-8006 FAX: (916) 322-6377



September 11, 1991

Mr. Jerry Rogers, Keeper National Register of Historic Places National Park Service U.S. Department of the Interior P.O. Box 37127 Washington, D.C. 20013-7127

Dear Mr. Rogers:

Subject: Nomination to the National Register of Historic Places REDLANDS SANTA FE DEPOT DISTRICT

We are submitting the above stated property for nomination to the National Register of Historic Places. The property is located in the county of: SAN BERNARDINO in: California

Sincerely,

Kathryn Gualtieri
Kathryn Gualtieri

State Historic Preservation Officer

Enclosures

ATTACHMENT E

RESOLUTION NO. 2022-19

A RESOLUTION OF THE HISTORIC AND SCENIC PRESERVATION COMMISSION OF THE CITY OF REDLANDS APPROVING CERTIFICATE OF APPROPRIATENESS NO. 666 FOR INSTALLATION OF A PERGOLA AND RETRACTABLE FABRIC AWNING ON THE NORTH SIDE OF THE HISTORIC CHAMBER OF COMMERCE BUILDING (HISTORIC LANDMARK NO. 40) LOCATED AT 347 ORANGE STREET.

WHEREAS, Property One, LLC has submitted an application for Certificate of Appropriateness No. 666 for the installation and construction of a new pergola and retractable fabric awning on the north side of the historic former Chamber of Commerce building (Historic Landmark No. 40), including ancillary structures such as fencing and decorative exterior lighting, located at 347 Orange Street (APN: 0169-281-39-0000) within the Santa Fe Depot National Historic District; and,

WHEREAS, notice of this Historic and Scenic Preservation Commission public hearing for the Project was duly published in the Redlands Daily Facts by the Secretary to the Historic and Scenic Preservation Commission; and,

WHEREAS, on December 1, 2022, the Historic and Scenic Preservation Commission held a public hearing and considered the staff report, oral report, the testimony and the written evidence submitted by and on behalf of the applicant and by members of the public; and,

WHEREAS, Public Resources Code Sections 15331 (Historical Resource Restoration/Rehabilitation) of the California Environmental Quality Act provides for exemption from environmental review, there is no substantial evidence of any potentially significant impacts, and the project qualifies for this exemption.

NOW, THEREFORE, BE IT RESOLVED by the Historic and Scenic Preservation Commission of the City of Redlands as follows:

- Section 1. The proposed project is exempt from the California Environmental Quality Act per Section 15331 for Historical Resource Restoration/Rehabilitation and there is no substantial evidence of any potentially significant environmental impacts.
- <u>Section 2.</u> The proposed Certificate of Appropriateness is hereby approved subject to the conditions of approval contained in Exhibit A attached to this Resolution.
- <u>Section 3.</u> This Resolution shall become effective upon adoption, and the ten (10) day appeal period shall end on December 11, 2022.

ADOPTED, SIGNED AND APPROVED this 1st day of December, 2022.

	Kurt Heidelberg, Chair
	Historic & Scenic Preservation Commission
ATTEST:	
Linda McCasland, Secretary	
I, Linda McCasland, Historic and Scenic	c Preservation Commission Secretary of the City of
	ng resolution was duly adopted by the Historic and
_	alar meeting thereof held on the 1st day of December,
2022, by the following vote:	
AYES:	
NOES:	
ABSENT: ABSTAINED:	
ABSTANCE.	
	Linda McCasland, Secretary
	Historic & Scenic Preservation
	Commission

EXHIBIT A CONDITIONS OF APPROVAL FOR CERTIFICATE OF APPROPRIATENESS NO. 666

- 1. This approval is for Certificate of Appropriateness No. 666 for the installation and construction of a new pergola and retractable fabric awning on the north side of the historic former Chamber of Commerce building (Historic Landmark No. 40) located at 347 Orange Street (APN: 0169-281-39-0000) within the Santa Fe Depot National Historic District.
- 2. This permit is granted for the plans dated November 1, 2022, ("the plans") on file with the Planning Division. The project shall conform to the plans, except as otherwise specified in these conditions. The Development Services Director is authorized to approve minor modifications to the approved project plans or any of the conditions of approval if such modifications shall achieve substantially the same results as would strict compliance with said plans and conditions.
- 3. Unless construction has commenced pursuant to a building permit, or a time extension is granted in accordance with Code, this application shall expire in eighteen (18) months from the approval date.

Note: This project can be extended by staff per Section 2.62.2009(K) for a period not to exceed 36 months.

- 4. The applicant for this permit, and its successors and assigns, shall defend, indemnify and hold harmless the City of Redlands, and its elected officials, officers, agents and employees, from and against any and all claims, actions, and proceedings to attack, set aside, void or annul the approval of this permit by the City, or brought against the City due to acts or omissions in any way connected to the applicant's project that is the subject of this permit. This indemnification shall include, but not be limited to, damages, fees, costs, liabilities, and expenses incurred in such actions or proceedings, including damages for the injury to property or persons, including death of a person, and any award of attorneys' fees. In the event any such action is commenced to attack, set aside, void or annul all, or any, provisions of this permit, or is commenced for any other reason against the City for acts or omissions relating to the applicant's project, within fourteen (14) City business days of the same, the applicant shall file with the City a performance bond or irrevocable letter of credit (together, the "Security") in a form and in an amount satisfactory to the City, to ensure applicant's performance of its defense and indemnity obligations under this condition. The failure of the applicant to provide the Security shall be deemed an express acknowledgement and agreement by the applicant that the City shall have the authority and right, without objection by the applicant, to revoke all entitlements granted for the project pursuant to this permit. The City shall have no liability to the applicant for the exercise of City's right to revoke this permit.
- 5. The issuance of any permits shall comply with all applicable provisions of the Redlands

Municipal Code.

- 6. Prior to issuance of a building permit, Developer shall submit final exterior building material(s) and color scheme for review and approval by the City Planner or designee.
- 7. No Certificate of Occupancy shall be granted, or building permit shall receive final approval and signature, until all conditions of approval have been satisfied.
- 8. Developer shall arrange for materials collection during construction, demolition, and occupancy with the City's Solid Waste Division, or Developer shall arrange for self-hauling to an authorized facility.

Brian Foote, City Planner
Historic Preservation Officer